An archaeological watching brief at 10 Endsleigh Court, Colchester, Essex

May 2001

on behalf of Colchester Borough Council

NGR: TL 9830 2515 Scheduled Ancient Monument: Essex SAM no 46 CAT project reference: 01/5H Colchester Museum accession code: 2001.101



Colchester Archaeological Trust

12 Lexden Road, Colchester, Essex CO3 3NF

tel./fax: (01206) 500124 tel.: (01206) 541051

email: archaeologists@colchester-arch-trust.co.uk

CAT Report 140

Contents

1	Summary	1
2	Introduction	1
3	Archaeological background	1
4	Aims and objectives	1
5	Methods	2
6	Results	2
7	Discussion	2
8	Archive deposition	2
9	References	2
10	Acknowledgements	3

after p 3 Figures

Summary sheet

List of figures

- Fig 1 Site location, scale 1:1250.
 Fig 2 Site plan, scale 1:50.
 Fig 3 Drawing of the eastern foundation trench section, scale 1:10.

1 Summary

Observations were made during groundworks for a new sun-lounge at 10 Endsleigh Court, Colchester, Essex. The foundations for the new sun-lounge were dug on an area that had been raised above the garden and had previously been used for a smaller sun-lounge, a patio and steps. Therefore only concrete, made-up ground and natural sand were encountered.

2 Introduction

- 2.1 This is the report on an archaeological watching brief carried out by the Colchester Archaeological Trust (CAT) on the 30th and 31st May 2001. The work was necessitated by the construction of a small sun-lounge. Planning permission and Scheduled Ancient Monument consent were given with the condition that an archaeological watching brief be carried out (Essex SAM no 46).
- 2.2 The site is located to the west of Colchester town centre just off Lexden Road, on the southern side of Endsleigh Court. The site is located at National Grid Reference TL 9830 2515 (Fig 1). The new sun-lounge is to be built to the rear of no 10, partly on the site of a demolished smaller sun-lounge and partly in an area of patio. The whole site covers an area of 4.25m x 4.95m. The area of the new sun-lounge and existing patio is raised above the level of the rest of the garden by 750mm. At the time that the patio was laid (probably in the 1970s), the area was terraced and a wall was built (Fig 2). The garden itself slopes down towards a stream.
- 2.3 This report follows the standards set out in the Borough Council's *Guidelines on standards and practices for archaeological fieldwork in the Borough of Colchester* (1999) and *Guidelines on the preparation and transfer of archaeological archives to Colchester Museums* (1996b), and the IFA's *Standard and guidance for an archaeological watching brief* (1999).

3 Archaeological background

- 3.1 The site occupies an area of Roman pottery- and tile-making as is shown by the numerous kilns found. In 1877, Joslin excavated five kilns just to the north of the site (Essex Heritage Conservation Record or EHCR 11693; Hull 1963, 2-9). A kiln has also been found at Kingswode Hoe School just opposite the site.
- **3.2** Occasional Roman burials have been found in this area. A burial in a lead coffin was found in 1973 at 55 Endsleigh Court, under the porch (EHCR 12530; Crummy 1992, 790).
- 3.3 The site lies just to the west of Sheepen, a late Iron Age settlement and industrial centre established by the Trinovantes tribe and maintained in the years after the Roman conquest. It is within the Scheduled Ancient Monument area no 46. Extensive excavations in the 1930s and smaller-scale work in 1970 and later have produced evidence of workshops engaged in a range of industrial activities including metal-working, enamelling, pottery-making and leatherworking in the areas to the west of the site (Hawkes & Hull 1947; Niblett 1985).

4 Aims and objectives

The aim of the watching brief was to identify and record any archaeological features, finds or deposits revealed by the groundworks. Particular attention was paid to possible Roman inhumations and kilns.

5 Methods

- 5.1 The fieldwork was carried out by Kate Orr. The size of the area excavated was 4.25m x 4.93m. Foundations were excavated with a mini-digger to a width of 560mm and depth varying between 950mm and 1.35m. The depth of the foundations was specified by Anglian Water due to the presence of a main sewer running east to west along the edge of the site.
- **5.2** A record of the position of the site excavations was made which has been reproduced as Figure 2. Soil types were noted. Section drawings were made of the layers in two areas, one of which has been reproduced as Figure 3.

6 Results

30th May - a visit was made to monitor the first foundation trench (north) which was dug to 950mm. This was dug through the area of the previous sun-lounge. All made-up ground with natural sand appearing at the bottom of the trench.

31st May - a second visit was made to monitor the remaining foundation trenches. These had been dug through the patio and, on the eastern and southern side, through some steps. Therefore 500mm of concrete was the first layer encountered on the eastern and southern sides. Below this was 350mm of mid-brown sandy silt make-up with small stones. This came down onto natural red/brown sand of 500mm thickness.

There were no features or finds of archaeological interest.

7 Discussion

The new sun-lounge was built on an area that had been artificially raised above the garden and used for a smaller sun-lounge and a patio with steps. Therefore only concrete, made-up ground and natural sand were encountered. There was not any topsoil remaining within the foundation trenches, which indicates that soil-stripping had taken place in the past, probably at the time of the laying of the patio and steps. If archaeological remains existed on the site, then it is likely that they were removed during this phase; however, there have been no reports of any archaeological finds made from this address.

8 Archive deposition

A copy of this report will be deposited permanently with Colchester Museum under accession code 2001.101.

9 References

Crummy, P, 1992 Colchester Archaeological Report 6, Excavations at Culver Street, the Gilberd School, and other sites in Colchester 1971-85, 790

Hawkes, C F C, & Hull, M R, 1947 Camulodunum, first report on the excavations at

Colchester 1930-39, Report of the Research Committee of the Society of Antiquaries, London, 14

Hull, M R, 1963 The Roman potters' kilns of Colchester, 2-9

Niblett, R, 1985 Sheepen: an early Roman industrial site at Camulodunum, Council for

British Archaeology Research Report, 57

10 Acknowledgements

The Colchester Archaeological Trust is grateful to the following for their help and cooperation: Deborah Priddy, English Heritage Inspector; Martin Winter, Archaeological Officer for Colchester Borough Council; and G Hill Builders.

Kate Orr, June 2001

© Colchester Archaeological Trust 2001

Distribution list:

Martin Winter, Colchester Borough Council Deborah Priddy, English Heritage Essex Heritage Conservation Record, Essex County Council

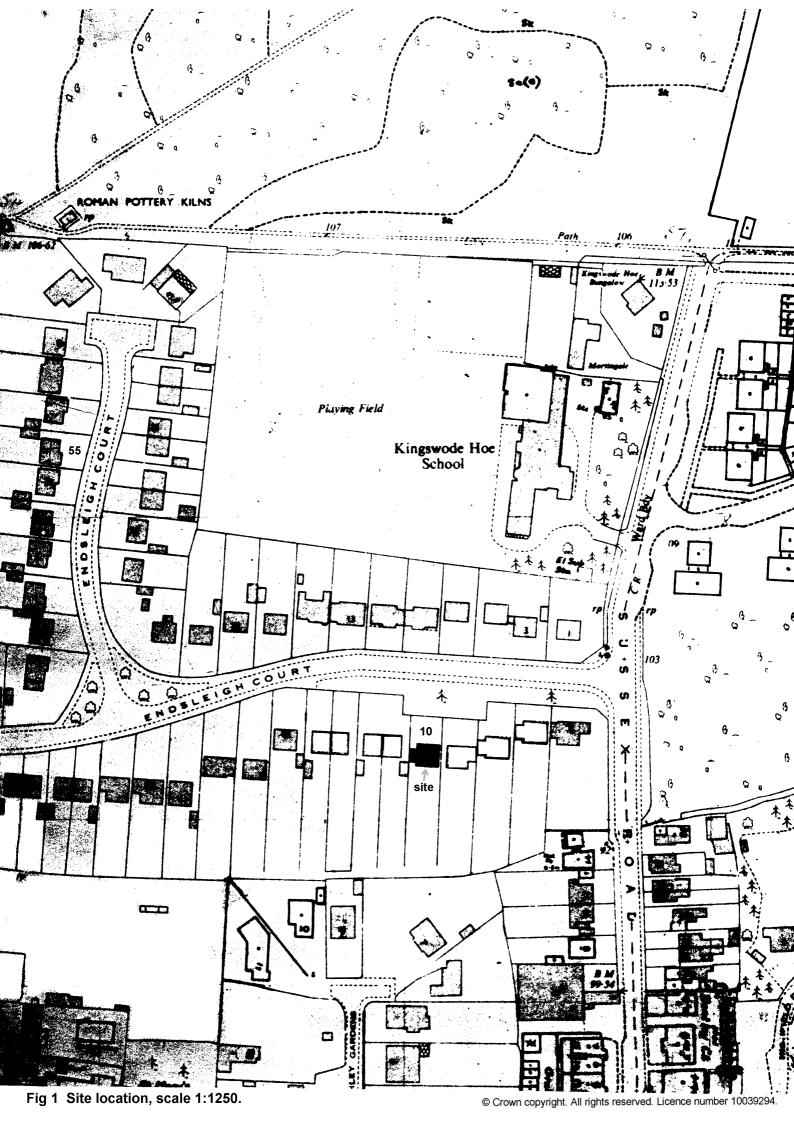


Colchester Archaeological Trust

12 Lexden Road, Colchester, Essex CO3 3NF tel./fax: (01206) 500124 tel.: (01206) 541051

email: archaeologists@colchester-arch-trust.co.uk

Checked by: Howard Brooks Date: 11.06.01



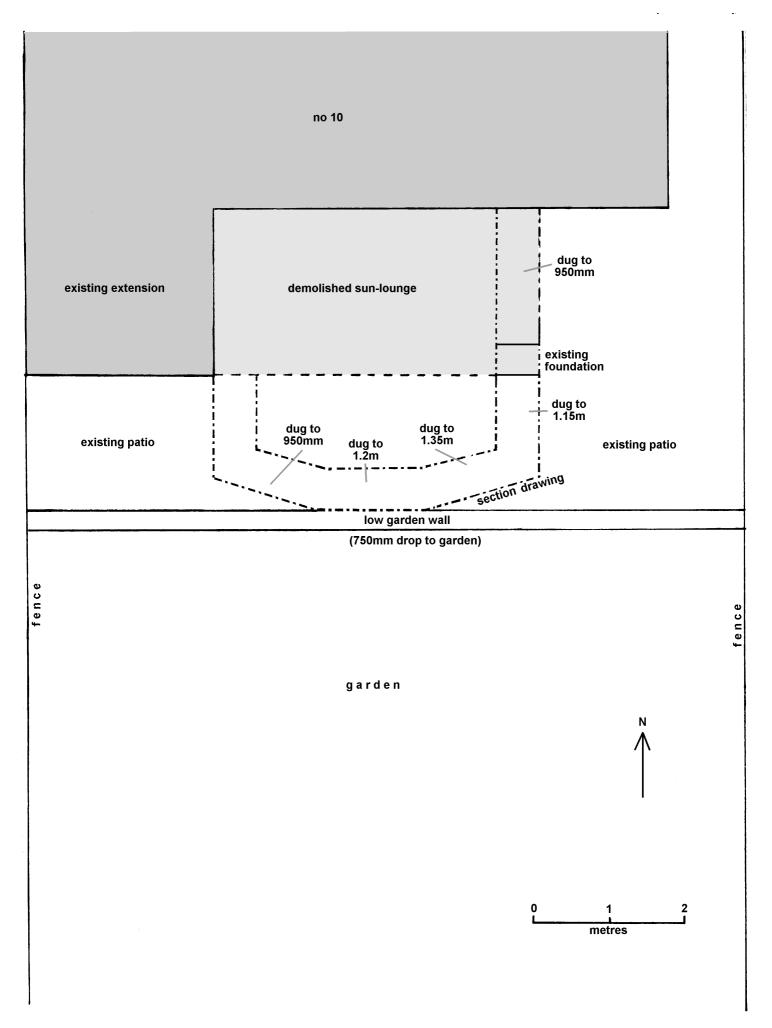


Fig 2 Site plan, scale 1:50.

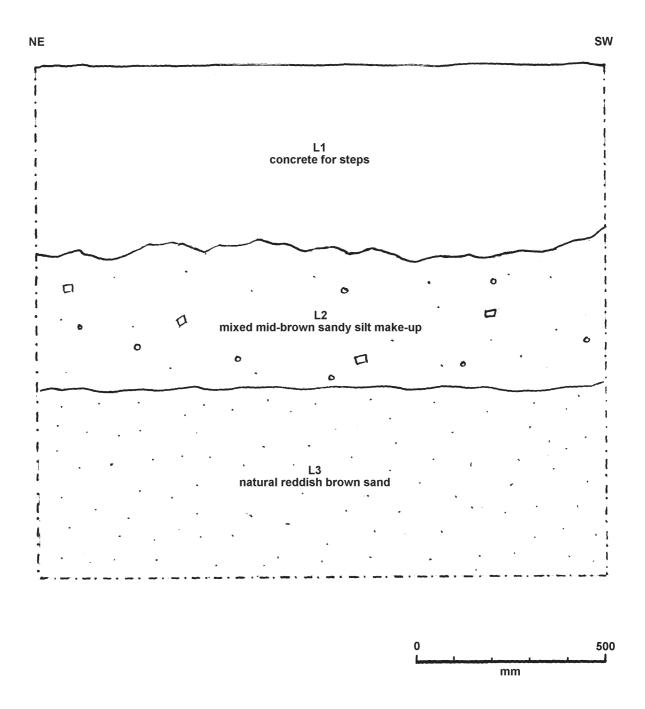


Fig 3 Drawing of south-eastern section of foundation trench, scale 1:10.

ESSEX HERITAGE CONSERVATION RECORD

SUMMARY SHEET

District: Colchester Borough	
Site code: 2001.101	
Site director/group: Colchester Archaeological Trust	
Size of area investigated: 4.25m x.4.9m	
Funding source: Colchester Borough Council	
Related EHCR nos: 12530 & 11693	

Final report: CAT Report 140 and summary in Essex Archaeology and History

Periods Represented: Modern

Summary of fiedlwork results:

Author of summary: Kate Orr

Observations were made during the groundworks for the construction of a sun-lounge at 10 Endsleigh Court. The new sun-lounge was built on an area that had been artificially raised above the garden and used for a smaller sun-lounge and a patio with steps. Therefore only concrete, made-up ground and natural sand were encountered. There was not any topsoil remaining within the foundation trenches, which indicates that soil-stripping had taken place in the past, probably at the time of the laying of the patio and steps. If archaeological remains existed on the site, then it is likely that they were removed during this phase; however, there have been no reports of any archaeological finds made from this address.

Date of summary: June 2001

Previous summaries/reports:	none	