Archaeological evaluation at Stanway School, Winstree Road, Stanway, Essex, CO3 0QA

October 2016



by Laura Pooley figures by Ben Holloway and Emma Holloway

fieldwork by Nigel Rayner and Robin Mathieson

Commissioned by Paul Botten, Stanley Bragg on behalf of Stanway School

NGR: TL 9558 2426 (centre) Planning reference: 160833 CAT project ref.: 16/10a

Colchester Museum accession code COLEM: 2016.102

CHER ref: ECC3899

OASIS reference: colchest3-265244



Colchester Archaeological Trust

Roman Circus House, Roman Circus Walk, Colchester, Essex, CO2 7GZ

tel.: 01206 501785 email: lp@catuk.org

CAT Report 1029 November 2016

Contents

Summary	1
Introduction	1
Archaeological background	1
Results	2
Finds	4
Discussion	4
Acknowledgements	4
References	4
Abbreviations and glossary	4
Contents of archive	5
Archive deposition	5
	Introduction Archaeological background Results Finds Discussion Acknowledgements References Abbreviations and glossary Contents of archive

Figures after p5

Appendix 1 CAT WSI Appendix 2 OASIS Summary

List of photographs, tables and figures

Cover: general site shot

Photograph 1	T1, looking S	2
Photograph 2	T3, looking E	3
Photograph 3	T6, looking N	3

- Fig 1 Site location
 Fig 2 Results
 Fig 3 Representative trench sections

1 Summary

An archaeological evaluation was carried out at Stanway School, Winstree Road, Stanway, Essex in advance of the construction of a mixed-use games area. Despite being located in an area of archaeological importance, no significant archaeological features or horizons were revealed.

2 Introduction (Fig 1)

This report presents the results of an archaeological evaluation at Stanway School, Winstree Road, Stanway, Essex which was carried out on the 7th-8th October 2016. The work was commissioned by Paul Botten (Stanley Bragg), on behalf of Stanway School, in advance of the construction of a mixed-use games area, and was undertaken by Colchester Archaeological Trust (CAT).

In response to consultation with Colchester Borough Council Planning Services (CBCPS), Colchester Borough Council Archaeological Advisor Jess Tipper advised that in order to establish the archaeological implications of this application, the applicant should be required to commission a scheme of archaeological investigation in accordance with paragraphs 128, 129 and 132 of the *National Planning Policy Framework* (DCLG 2012).

All archaeological work was carried out in accordance with a *Brief for Trenched Archaeological Evaluation*, detailing the required archaeological work, written by Jess Tipper (CBCPS 2016), and a written scheme of investigation (WSI) prepared by CAT in response to the brief and agreed with CBCPS (CAT 2016).

In addition to the brief and WSI, all fieldwork and reporting was done in accordance with English Heritage's *Management of Research Projects in the Historic Environment (MoRPHE)* (English Heritage 2006), and with *Standards for field archaeology in the East of England* (EAA **14** and **24**). This report mirrors standards and practices contained in the Institute for Archaeologists' *Standard and guidance for archaeological evaluation* (CIfA 2014a) and *Standard and guidance for the collection, documentation, conservation and research of archaeological materials* (CIfA 2014b).

3 Archaeological background

The following archaeological background draws on the major published sources for Colchester archaeology (listed below), the Colchester Historic Environment Record (CHER) (formally Urban Archaeological Database (UAD)) and the Essex Historic Environment Record (EHER).

The EHER/CHER shows that the development site lies in an area of known archaeological potential. The site lies within the late Iron Age Oppidum of *Camulodunum*, 1.3 miles to the northwest of the Gosbecks complex (EHER 11643). Gosbecks has an extensive history of use throughout the Late Iron Age and Roman period. During the Late Iron Age it was the focus of a native tribal centre, with an enclosed farmstead connected to the corresponding field systems by a network of droveways. It was also protected by a series of earthwork fortifications or dykes. The outermost of these defensive earthworks, Grymes Dyke (EHER 11637) is located 600m to the east of the development site. The Gosbecks site is thought to contain a funerary enclosure which after the Roman invasion saw the construction of a Romano-Celtic temple complex (EHER 11649), along with other large public buildings including a theatre (EHER 11646, 11647). Both the Gosbecks site and Grymes Dyke are listed as scheduled ancient monuments.

Approximately 1 mile to the south of the proposed site was the Stanway burial complex (EHER 12552). Located here was a series of five enclosures consisting of an Iron Age

farmstead and four Late Iron Age funerary enclosures of high status individuals (Crummy *et al*, 2007).

Late last year (2015, report pending), excavations at Fiveways Fruit Farm 0.68 miles to the south revealed three Middle Iron Age farmsteads with at least one roundhouse, set within a larger field system. Medieval and post-medieval field systems were also identified on the site.

In addition, cropmark trackways and field boundaries have been identified to the east and west of the school on aerial photographs (EHER 11884, 11942). The conjectured line of a Roman road passes 250m to the south of the school (EHER 11823). Worked flints (suggestive of prehistoric activity) were found to the southwest in 1963 (EHER 11789).

In 2004-5 a watching brief carried out at Stanway School (CAT Report 340; CHER ECC2557) revealed two parallel ditches on an east to west alignment and five other features which may or may not be archaeologically significant.

4 Results (Figs 2-3)

Six trial-trenches were machine dug under archaeological supervision. The trenches were positioned to sample all parts of the site with each measuring 15m long by 1.8m wide (162m²).

All of the trenches were excavated through modern topsoil (L1, c 110-160mm thick) and a medium yellow/mottled grey/brown sandy silt subsoil (L2, c 160-220mm thick) onto natural orange/grey sand (L3). No significant archaeological features or horizons were identified in any of the trenches.



Photograph 1 T1, looking S



Photograph 2 T3, looking E



Photograph 2 T6, looking N

5 Finds

There were no archaeological finds.

6 Discussion

Despite being located in an area of archaeological importance, no significant archaeological features or horizons were revealed.

7 Acknowledgements

CAT thanks Paul Botten (Stanley Bragg) and Stanway School for commissioning and funding the work. The project was managed by C Lister and carried out by N Rayer and R Mathieson. Figures were prepared by B Holloway and E Holloway. The project was monitored for the CBCPS by Jess Tipper.

8 References

Note: all CAT reports, except for DBAs, are available online in PDF format at http://cat.essex.ac.uk

CBC	2016	Brief for Trenched Archaeological Evaluation at Stanway School, Winstree Road, Stanway, by J Tipper
CAT	2014	Health & Safety Policy
CAT	2016	Written Scheme of Investigation (WSI) for an archaeological evaluation at Stanway School, Winstree Road, Stanway, Essex, CO3 0QA
CAT Report 340	2005	Report on a watching brief: Stanway Secondary School, Winstree Road, Colchester, Essex
ClfA	2014a	Standard and Guidance for an archaeological evaluation
ClfA	2014b	Standard and guidance for the creation, compilation, transfer and deposition of archaeological archives
CIfA	2014c	Standard and guidance for the collection, documentation, conservation and research of archaeological materials
Crummy, et al	2007	Stanway: An Elite Burial Site at Camulodunum. Britannia Monograph Series 24 .
DCLG	2012	National Planning Policy Framework
English Heritage	2006	Management of Research Projects in the Historic Environment (MoRPHE)
Gurney, D	2003	Standards for field archaeology in the East of England. East Anglian Archaeology Occasional Papers 14 (EAA 14).
Medlycott, M	2011	Research and archaeology revisited: A revised framework for the East of England. East Anglian Archaeology Occasional Papers 24 (EAA 24)

9 Abbreviations and glossary

CAT Colchester Archaeological Trust

CBCPS Colchester Borough Council Planning Services

CBM brick/tile (ceramic building material)
ClfA Chartered Institute for Archaeologists

context specific location of finds on an archaeological site

feature (F) an identifiable thing like a pit, a wall, a drain: can contain 'contexts'

layer (L) distinct or distinguishable deposit of soil medieval period from AD 1066 to Henry VIII modern period from c AD 1800 to the present

natural geological deposit undisturbed by human activity

NGR National Grid Reference post-medieval from Henry VIII to *c* AD 1800

residual something out of its original context, eg a Roman coin in a modern pit

Roman the period from AD 43 to c AD 410

Section (abbreviation sx or Sx) vertical slice through feature/s or layer/s

UAD Urban Archaeological Database

WSI Written Scheme of Investigation

10 Contents of archive

Finds: n/a

Paper and digital record

One A4 document wallet containing: The report (CAT Report 1029)

CBCPS Evaluation Brief, CAT Written Scheme of Investigation Original site record (Feature and layer sheets, Finds record, plans) Site digital photos and log, Architectural plans, Attendance register, Risk assessment

11 Archive deposition

The paper and digital archive is currently held by the Colchester Archaeological Trust at Roman Circus House, Roman Circus Walk, Colchester, Essex, CO2 7GZ, but will be permanently deposited with Colchester Museum under accession code: COLEM 2016.102.

© Colchester Archaeological Trust 2016

Distribution list

Paul Botten, Stanley Bragg Stanway School Jess Tipper, Colchester Borough Council Planning Services Essex Historic Environment Record



Colchester Archaeological Trust

Roman Circus House, Roman Circus Walk, Colchester, Essex, CO2 7GZ

tel.: 01206 501785 email: lp@catuk.org

Checked by: Philip Crummy Date: 24/11/2016

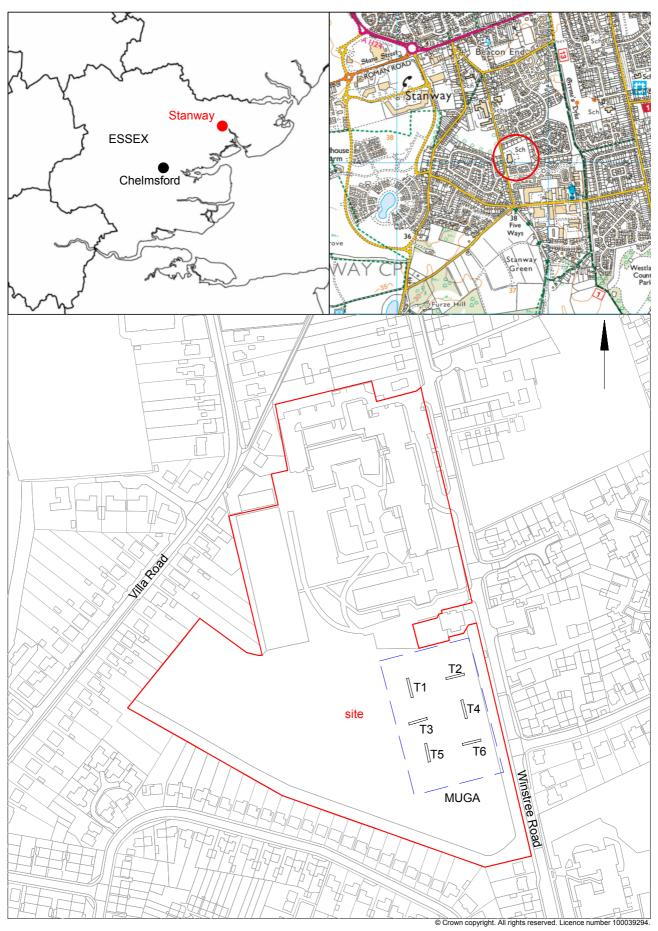


Fig 1 Site location and trench positions.

MUGA (mixed-use games area) shown in dashed blue.

200 m

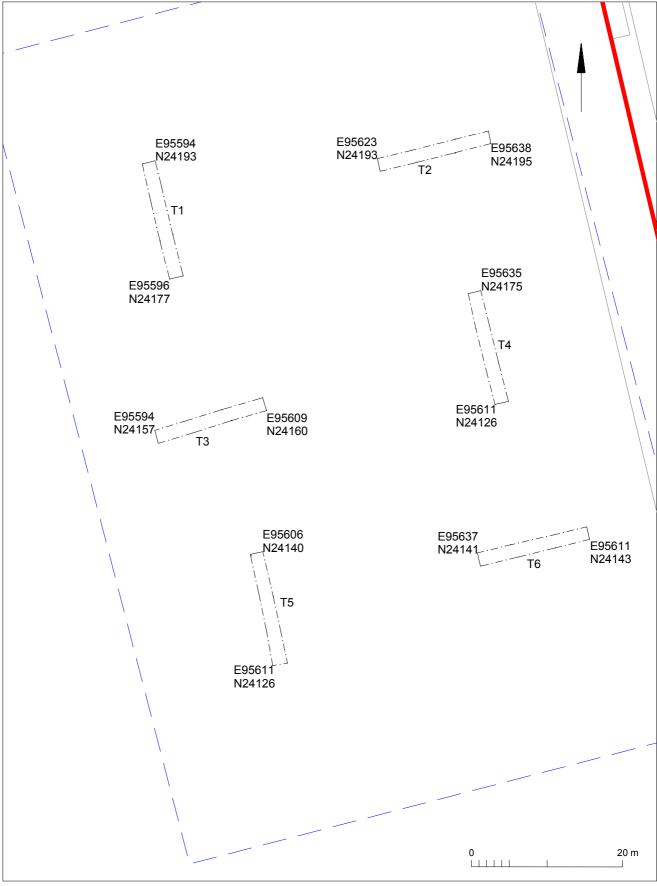


Fig 2 Results

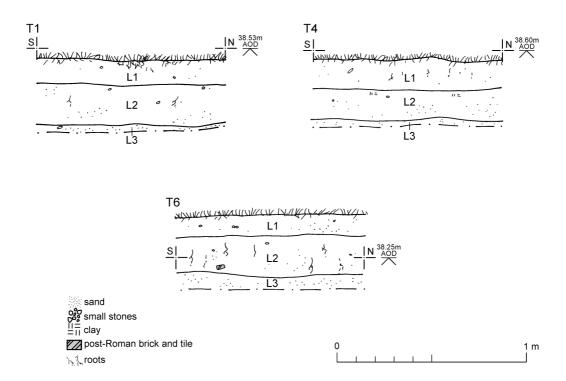


Fig 3 Representative trench sections.

Essex Historic Environment Record/ Essex Archaeology and History

Summary sheet

Address: Stanway School, Win CO3 0QA	stree Road, Stanway, Essex,		
Parish: Colchester	District: Colchester		
NGR: TL 9558 2426 (centre)	Site code: CAT project ref.: 16/10a CHER ref: ECC3899 OASIS ref: colchest3-265244		
Type of work: Evaluation	Site director/group: Colchester Archaeological Trust		
Date of work: 7th-8th October 2016	Size of area investigated: Six trenches, each 15m long by 1.8m wide, totalling 162m².		
Location of curating museum: Colchester museum accession code COLEM: 2016.102	Funding source: school		
Further seasons anticipated? Not known	Related CHER/EHER number: EHER 11637, 11643, 11646-7, 11649, 11789, 11823, 11884, 11942, 12552; CHER ECC2557		
Final report: CAT Report 1029			
Periods represented: Modern			
Summary of fieldwork results: An archaeological evaluation was carried out at Stanway School, Winstree Road, Stanway, Essex in advance of the construction of a mixed-use games area. Despite being located in an area of archaeological importance, no significant archaeological features or horizons were revealed.			
Previous summaries/reports: –			
CBC monitor: Jess Tipper			
Keywords: –	Significance: –		
Author of summary: Laura Pooley	Date of summary: November 2016		

Written Scheme of Investigation (WSI) for archaeological evaluation at Stanway School, Winstree Road, Stanway, Essex, CO3 0QA

NGR: TL 9558 2426 (centre)

Planning reference: 160833

Commissioned by: Paul Botten, Stanley Bragg

Client: Stanway School

Curating Museum: Colchester

Museum accession code: COLEM: 2016.102

Colchester HER: ECC3899 CAT Project code: 16/10a OASIS ref.: colchest3-265244

Site Manager: Chris Lister

CBC monitor: Jess Tipper

This WSI written: 07.10.2016



COLCHESTER ARCHAEOLOGICAL TRUST, Roman Circus House, Roman Circus Walk Colchester, Essex, C02 7GZ *tel:* 01206 501785

email: archaeologists@catuk.org

Site location and description

The proposed development site is located within the grounds of Stanway School, Winstree Road, Stanway, Essex approximately 2.7 miles WSW of the centre of Colchester (Fig 1). Site centre is NGR TL 9558 2426.

Proposed work

The proposed development comprises the construction of a new mixed-use games area (MUGA).

Archaeological background

The following archaeological background draws on the major published sources for Colchester archaeology (listed below), and also on the Colchester HER (previously Urban Archaeological Database (UAD)) and the Essex Historic Environment Record (EHER).

The EHER/CHER shows that the development site lies in an area of known archaeological potential. The site lies within the late Iron Age Oppidum of *Camulodunum*, 1.3 miles to the northwest of the Gosbecks complex (EHER 11643). Gosbecks has an extensive history of use throughout the Late Iron Age and Roman period. During the Late Iron Age it was the focus of a native tribal centre, with an enclosed farmstead connected to the corresponding field systems by a network of droveways. It was also protected by a series of earthwork fortifications or dykes. The outermost of these defensive earthworks, Grymes Dyke (EHER 11637) is located 600m to the east of the development site. The Gosbecks site is thought to contain a funerary enclosure which after the Roman invasion saw the construction of a Romano-Celtic temple complex (EHER 11649), along with other large public buildings including a theatre (EHER 11646, 11647). Both the Gosbecks site and Grymes Dyke are listed as scheduled ancient monuments.

Approximately 1 mile to the south of the proposed site was the Stanway burial complex (EHER 12552). Located here was a series of five enclosures consisting of an Iron Age farmstead and four Late Iron Age funerary enclosures of high status individuals (Crummy *et al*, 2007).

Late last year (2015, report pending), excavations at Fiveways Fruit Farm 0.68 miles to the south revealed three Middle Iron Age farmsteads with at least one roundhouse, set within a larger field system. Medieval and post-medieval field systems were also identified on the site.

In addition, cropmark trackways and field boundaries have been identified to the east and west of the school on aerial photographs (EHER 11884, 11942). The conjectured line of a Roman road passes 250m to the south of the school (EHER 11823). Worked flints (suggestive of prehistoric activity) were found to the southwest in 1963 (EHER 11789).

In 2004-5 a watching brief carried out at Stanway School (CAT Report 340; CHER ECC2557) revealed two parallel ditches on an east to west alignment and five other features which may or may not be archaeologically significant.

Planning background

A planning application was made to Colchester Borough Council in April 2016 (application no. 160833) proposing demolition of teaching building (Gainsborough block) and erection of replacement building (Arts building), new Science Wing, enclosure of existing area with roof and facade to create multi-use space and kitchen extension, new multi-use games area (MUGA)

As the site lies within an area highlighted by the EHER / CHER as having a high potential for archaeological deposits, an archaeological condition was recommended by the Colchester Borough Council Archaeological Advisor (CBCAA). This recommendation was for an

archaeological evaluation by trial-trenching and was based on the guidance given in the *National Planning Policy Framework* (DCLG 2012).

Requirement for work

The required work is for archaeological evaluation by trial-trenching. Details are given in a Project Brief written by CBCAA (CBC 2016).

Specifically, three trial-trenches (labelled 'A' on Fig 1), each measuring 15m long by 1.8m wide, will be laid out across the MUGA site.

If archaeological remains are identified with the first three trenches, another three trial-trenches (labelled 'B' on Fig 1) will be excavated. They will also measure 15m long by 1.8m wide. If no, archaeological remains are identified in the first three trenches, the final three will not be excavated.

The trial-trenching is required to:

- Identify the date, approximate form and purpose of any archaeological deposit, together with its likely extent, localised depth and quality of preservation.
- Evaluate the likely impact of past land uses, and the possible presence of masking colluvial/alluvial deposits.
- Establish the potential for the survival of environmental evidence
- Provide sufficient information to construct an archaeological conservation strategy, dealing with preservation, the recording of archaeological deposits, working practices, timetables and orders of cost.

The CBCAA may decide that further evaluation is required if unusual deposits or other archaeological finds of significance are recovered. This would be the subject of an additional brief.

General methodology

All work carried out by CAT will be in accordance with:

- Professional standards of the Chartered Institute for Archaeologists, including its Code of Conduct (ClfA 2014a-c)
- Standards and Frameworks published by East Anglian Archaeology (Gurney 2003, Medlycott 2011)
- Required standards of fieldwork in Colchester Borough (CM 2008a, b)
- Relevant Health & Safety guidelines and requirements (CAT 2014)
- The Project Brief issued by CBCAA (CBC 2016)

Professional CAT field archaeologists will undertake all specified archaeological work, for which they will be suitably experienced and qualified.

Notification of the supervisor/project manager's name and the start date for the project will be provided to CBCAA one week before start of work.

Unless it is the responsibility of other site contractors, CAT will study mains service locations and avoid damage to these.

A project or site code will be sought from the curating museum, as appropriate to the project. This code will be used to identify the finds bags and boxes, and the project archive when it is deposited at the curating museum.

Staffing

The number of field staff for this project is estimated as follows: one supervisor and one archaeologist for two days.

In charge of day-to-day site work: Ben Holloway.

Evaluation methodology

All topsoil removal and ground reduction will be done with a toothless bucket under the supervision of an archaeologist.

If archaeological features or deposits are uncovered, these will be excavated by hand, planned and recorded. This includes a 50% sample of discrete features (pits, etc) and 10% of linear features (ditches, etc) in 1m sections where this is possible.

Fast hand-excavation techniques involving (for instance) picks, forks and mattocks will not be used on complex stratigraphy.

A metal detector will be used to examine the site, spoil heaps, and the finds recovered.

Individual records of excavated contexts, layers, features or deposits will be entered on proforma record sheets. Registers will be compiled of finds, small finds and soil samples.

All features and layers or other significant deposits will be planned, and their profiles or sections recorded. The normal scale will be site plans at 1:20 and sections at 1:10, unless circumstances indicate that other scales would be appropriate.

Samples will be taken based on the strategy requested by CBCAA (see 'Environmental Sampling Policy' below)

Site surveying

The evaluation trench and any features will be surveyed by Total Station, unless the particulars of the features indicate that manual planning techniques should be employed. Normal scale for archaeological site plans and sections is 1:20 and 1:10 respectively, unless circumstances indicate that other scales would be more appropriate.

The site grid will be tied into the National Grid. Corners of excavation areas will be located by NGR coordinates.

Environmental sampling policy

The number and range of samples collected will be adequate to determine the potential of the site, with particular focus on palaeoenvironmental remains including both biological remains (e.g. plants, small vertebrates) and small sized artefacts (e.g. smithing debris), and to provide information for sampling strategies on any future excavation. Samples will be collected for potential micromorphical and other pedological sedimentological analysis. Environmental bulk samples will be 40 litres in size (assuming context is large enough)

Sampling strategies will address questions of:

- the range of preservation types (charred, mineral-replaced, waterlogged), and their quality
- concentrations of macro-remains
- and differences in remains from undated and dated features
- variation between different feature types and areas of site

CAT has an arrangement with Val Fryer (Loddon) whereby any potentially rich environmental layers or features will be appropriately sampled as a matter of course. Val Fryer will do any processing and reporting.

Should any complex, or otherwise outstanding deposits be encountered, VF will be asked onto site to advise. Waterlogged 'organic' features will always be sampled. In all cases, the advice of VF and/or the Historic England Regional Advisor in Archaeological Science (East of

England) on sampling strategies for complex or waterlogged deposits will be followed, including the taking of monolith samples.

Human remains

CAT follows the policy of leaving human remains *in situ* unless there is a clear indication that the remains are in danger of being compromised as a result of their exposure. As the requirement for work is for full excavation any human remains encountered on the site will be subject to the following criteria: if it is clear from their position, context, depth, or other factors that the remains are ancient, then normal procedure is to apply to the Ministry of Justice for a licence to remove them. In that case, conditions laid down by the license will be followed. If it seems that the remains are not ancient, then the coroner, the client, and CBCAA will be informed, and any advice and/or instruction from the coroner will be followed.

Photographic record

Will include both general and feature-specific photographs, the latter with scale and north arrow. A photo register giving context number, details, and direction of shot will be prepared on site, and included in site archive.

Finds

All significant finds will be retained.

All finds, where appropriate, will be washed and marked with site code and context number.

Stephen Benfield (CAT) normally writes our finds reports. Some categories of finds are automatically referred to other CAT specialists:

animal bones (small groups): Pip Parmenter

flints: Adam Wightman

or to outside specialists:

small finds, metalwork, coins, etc: Pip Parmenter

animal bones (large groups) and human remains: Julie Curl (Sylvanus)

environmental processing and reporting: Val Fryer (Loddon)

conservation of finds: staff at Colchester Museum

Other specialists whose opinion can be sought on large or complex groups include:

Roman brick/tile: Ernest Black Roman glass: Hilary Cool Prehistoric pottery: Paul Sealey

Other: Historic England Regional Adviser in Archaeological Science (East of

England).

All finds of potential treasure will be removed to a safe place, and the coroner informed immediately, in accordance with the rules of the Treasure Act 1996. The definition of treasure is given in pages 3-5 of the Code of Practice of the above act. This refers primarily to gold or silver objects.

Requirements for conservation and storage of finds will be agreed with the appropriate museum prior to the start of work, and confirmed to CBCAA.

Post-excavation assessment

Once fieldwork has finished the need for a post-excavation assessment will be discussed and agreed with CBCAA.

If a post-excavation assessment is required by CBCAA, it will be normally be submitted within 2 months of the end of fieldwork, or as quickly as is reasonably practicable and at a time agreed with CBCAA. It will be a clear and concise assessment of the archaeological value and significance of the results, and will identify the research potential in the context of the

Regional Research Framework. It will include an Updated Project Design, with a timetable, for analysis, dissemination and archive deposition.

Where archaeological results do not warrant a post-excavation assessment, preparation of the normal site report will begin.

Results

Notification will be given to CBCAA when the fieldwork has been completed.

An appropriate archive will be prepared to minimum acceptable standards outlined in *Management of Research Projects in the Historic Environment* (English Heritage 2006).

The report will be submitted within 6 months of the end of fieldwork, with a copy supplied to CBCAA as a PDF.

The report will contain:

- The aims and methods adopted in the course of the archaeological project.
- Location plan of the excavation area in relation to the proposed development. At least two corners of the area will be given 10 figure grid references.
- A section drawing showing depth of deposits from present ground level with Ordnance Datum, vertical and horizontal scale (if this can be safely done)
- Archaeological methodology and detailed results including a suitable conclusion and discussion and results referring to Regional Research Frameworks (Medlycott 2011).
- All specialist reports or assessments
- A concise non-technical summary of the project results.

An EHER summary sheet will also be completed within four weeks and supplied to CBCAA.

Results will be published, to at least a summary level (i.e. round-up in *Essex Archaeology & History*) in the year following the archaeological field work. An allowance will be made in the project costs for the report to be published in an adequately peer reviewed journal or monograph series

Archive deposition

It is a policy of Colchester Borough Council that the integrity of the site archive be maintained (i.e. all finds and records should be properly curated by a single organisation), with the archive available for public consultation. To achieve this desired aim it is assumed that the full archive will be deposited in Colchester Museums *unless otherwise agreed in advance*. (A full *copy* of the archive shall in any case be deposited).

By accepting this WSI, the client agrees to deposit the archive, including all artefacts, at Colchester & Ipswich Museum.

The requirements for archive storage will be agreed with the curating museum.

If the finds are to remain with the landowner, a full copy of the archive will be housed with the curating museum.

The archive will be deposited with Colchester & Ipswich Museum within 3 months of the completion of the final publication report, with a summary of the contents of the archive supplied to CBCAA.

Monitoring

CBCAA will be responsible for monitoring progress and standards throughout the project, and will be kept regularly informed during fieldwork, post-excavation and publication stages.

Notification of the start of work will be given to CBCAA one week in advance of its commencement.

Any variations in this WSI will be agreed with CBCAA prior to them being carried out. CBCAA will be notified when the fieldwork is complete.

The involvement of CBCAA shall be acknowledged in any report or publication generated by this project.

References

CAT	2014	Health & Safety Policy
CAT Report	2005	Report on a watching brief: Stanway Secondary School, Winstree Road,
340		Colchester, Essex
CBCPS	2016	Brief for Archaeological Trenched Evaluation at The Stanway School,
		Winstree Road, Stanway, CO3 0QA
ClfA	2014a	Standard and Guidance for an archaeological watching brief
ClfA	2014b	Standard and guidance for the creation, compilation, transfer and deposition of archaeological archives
ClfA	2014c	Standard and guidance for the collection, documentation, conservation and research of archaeological materials
Crummy, et al	2007	Stanway: An Elite Burial Site at Camulodunum. Britannia Monograph Series 24 .
DCLG	2012	National Planning Policy Framework
English	2006	Management of Research Projects in the Historic Environment (MoRPHE)
Heritage		
Gurney, D	2003	Standards for field archaeology in the East of England. East Anglian
		Archaeology Occasional Papers 14 (EAA 14).
Medlycott, M	2011	Research and archaeology revisited: A revised framework for the East of
		England. East Anglian Archaeology Occasional Papers 24 (EAA 24)

L Pooley



Colchester Archaeological Trust Roman Circus House Roman Circus Walk Colchester Essex C02 2GZ

tel: 01206 501785 email: lp@catuk.org

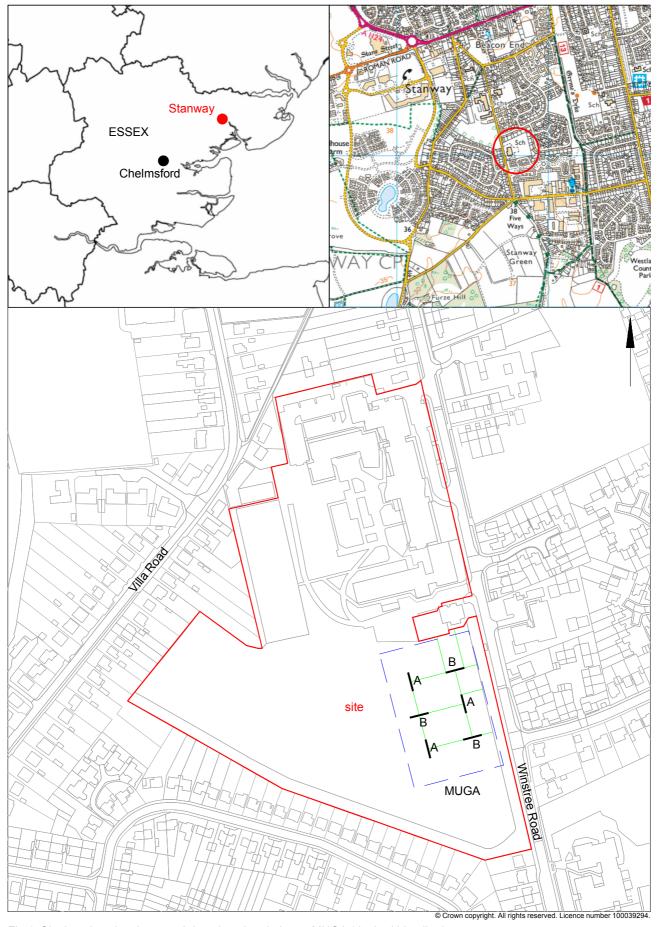


Fig 1 Site location showing trench locations in relation to MUGA (dashed blue line).

0 100 m

OASIS DATA COLLECTION FORM: England

List of Projects | Manage Projects | Search Projects | New project | Change your details | HER coverage | Change country | Log out

Printable version

OASIS ID: colchest3-265244

Project details

Project name Archaeological evaluation at Stanway School, Winstree Road, Stanway, Essex, CO3

0QA

Short description of the project

An archaeological evaluation was carried out at Stanway School, Winstree Road,

Stanway, Essex in advance of the construction of a mixed-use games area. Despite being located in an area of archaeological importance, no significant archaeological features or

horizons were revealed.

16/10a - Contracting Unit No.

160833 - Planning Application No.

COLEM: 2016,102 - Museum accession ID

Start: 07-10-2016 End: 08-10-2016 Project dates

Previous/future

work

Yes / Not known

Any associated

project reference

codes

ECC3899 - HER event no.

Type of project Field evaluation

Site status None

Current Land use Community Service 1 - Community Buildings

Monument type N/A None Significant Finds N/A None

Methods & techniques

"""Sample Trenches"""

Development type Large/ medium scale extensions to existing structures (e.g. church, school, hospitals, law

courts, etc.)

Prompt Planning condition

Position in the planning process Not known / Not recorded

Project location

Country England

ESSEX COLCHESTER COLCHESTER Stanway School, Winstree Road Site location

Postcode CO3 0QA Study area 162 Square metres

Site coordinates TL 9958 2426 51.88060286416 0.900059750702 51 52 50 N 000 54 00 E Point

Height OD /

Depth

Min: 38,21m Max: 38,41m

Project creators

Name of Organisation Colchester Archaeological Trust

Project brief

originator

CBC Archaeological Officer

Project design originator

Laura Pooley

Project

Chris Lister

director/manager

Project supervisor Nigel Rayner

Type of

sponsor/funding

body

School

Project archives

Physical Archive

Exists?

Digital Archive recipient

Colchester Museum

Digital Archive ID

COLEM: 2016.102

Digital Contents

"none"

No

Digital Media available

"Survey", "Images raster / digital photography"

Paper Archive

recipient

Colchester Museum

Paper Archive ID COLEM: 2016,102

Paper Contents

Paper Media

available

"Context sheet", "Miscellaneous Material", "Photograph", "Plan", "Report", "Section"

Project bibliography 1

Grey literature (unpublished document/manuscript)

Publication type

Title Archaeological evaluation at Stanway School, Winstree Road, Stanway, Essex, CO3

0QA: October 2016

Author(s)/Editor(s) Pooley, L.

CAT Report 1029

Other bibliographic details

2016 Date

Issuer or publisher Colchester Archaeological Trust

Place of issue or

Colchester

publication

Description A4 ringbound loose leaf

URL http://cat.essex.ac.uk/all-reports.html Entered by Laura Pooley (Ip@catuk.org)

Entered on 25 November 2016

OASIS:

Please e-mail Historic England for OASIS help and advice © ADS 1996-2012 Created by Jo Gilham and Jen Mitcham, email Last modified Wednesday 9 May 2012 Cite only: http://www.oasis.ac.uk/form/print.cfm?id=269725 for this page