Archaeological monitoring and recording at 1 Alton Drive, Colchester, Essex, CO3 3ST

December 2016



by Laura Pooley

figures by Laura Pooley and Emma Holloway

fieldwork by Nigel Rayner

on behalf of Ross Carroll

NGR: TL 9857 2410 (centre) Planning reference: 160094 CAT project ref.: 16/11j

Colchester Museum accession code COLEM: 2016.117

CHER ref: ECC3902

OASIS reference: colchest3-269710



Colchester Archaeological Trust

Roman Circus House, Roman Circus Walk, Colchester, Essex, CO2 7GZ

tel.: 01206 501785 email: lp@catuk.org

CAT Report 1046 December 2016

Contents

| 1 | Summary | 1 |
|----|----------------------------|---|
| 2 | Introduction | 1 |
| 3 | Archaeological background | 1 |
| 4 | Results | 2 |
| 5 | Finds | 3 |
| 3 | Discussion | 3 |
| 7 | Acknowledgements | 3 |
| 3 | References | 3 |
| 9 | Abbreviations and glossary | 4 |
| 10 | Contents of archive | 4 |
| 11 | Archive deposition | 4 |
| | | |

Figures after p5

EHER summary sheet

Appendix 1 CAT WSI

Appendix 2 OASIS Summary

List of photographs and figures

Cover: general site shot

Photographs 1-2 Foundation trench, looking SE and drainage trench, looking NE

Fig 1 Fig 2 Fig 3 Site location

Results

Representative section

1 Summary

Archaeological monitoring and recording was carried out at 1 Alton Drive, Colchester, Essex during groundworks for the construction of front and rear extensions. Despite being located in an area of known Roman burials, no significant archaeological features or horizons were exposed.

2 Introduction (Fig 1)

This report presents the results of archaeological monitoring and recording at 1 Alton Drive, Colchester, Essex which was carried out between 1st-5th December 2016. The work was commissioned by Ross Carroll in advance of the construction of front and rear extensions, and was undertaken by Colchester Archaeological Trust (CAT).

In response to consultation with Colchester Borough Council Planning Services (CBCPS), the Colchester Borough Council Archaeological Advisor Jess Tipper advised that in order to establish the archaeological implications of this application, the applicant should be required to commission a scheme of archaeological investigation in accordance with paragraphs 128, 129 and 132 of the *National Planning Policy Framework* (DCLG 2012).

All archaeological work was carried out in accordance with a *Brief for Continuous Archaeological Recording*, detailing the required archaeological work, written by Jess Tipper (CBCPS 2015), and a written scheme of investigation (WSI) prepared by CAT in response to the brief and agreed with CBCPS (CAT 2015).

In addition to the brief and WSI, all fieldwork and reporting was done in accordance with English Heritage's *Management of Research Projects in the Historic Environment (MoRPHE)* (English Heritage 2006), and with *Standards for field archaeology in the East of England* (EAA **14** and **24**). This report mirrors standards and practices contained in the Institute for Archaeologists' *Standard and guidance for archaeological watching brief* (ClfA 2014a) and *Standard and guidance for the collection, documentation, conservation and research of archaeological materials* (ClfA 2014b).

3 Archaeological background

The following archaeological background draws on the major published sources for Colchester archaeology (listed below), and also on the Colchester Historic Environment Record (CHER) and the Essex Historic Environment Record (EHER).

The development site is located in an area rich in archaeological remains. It lies within the Late Iron Age *oppidum* of Camulodunum, which was defined by a system of defensive dykes. One of these, Lexden Dyke, extends roughly north-south through Lexden Park 380m west of the development site (*CAR* 11, 34-45).

It is also situated towards the east of the Lexden cemetery (*CAR* **6**, 281; *CAR* **11**, 164-169). The core of the cemetery, measuring around 75m across with at least 27 cremation burials, lies approximately 200m west/southwest on St Clare Road and is of a Late Iron Age date (*ibid*). Later burials, 1st century BC to the 3rd century AD, were then more widely scattered throughout the area of St Clare Road, Fitzwalter Road and to the south of Lexden Road (*CAR* **11**, 164-9).

Approximately 250m to the southwest lies the Lexden Tumulus, an Iron Age barrow excavated in 1924 which produced a rich Belgic burial with the remains of funerary bronzes, gold and silver objects and a coin with the head of Augustus mounted as a medallion. Various pottery finds date the burial (a cremation) to just before the Roman conquest. The burial mound has variably thought to be that of *Addedomarus* (*CAR* 11, 85-94, Foster 1986) or Tasciovanus (Philip Crummy, pers comm).

CAT has undertaken a number of other fieldwork projects in the adjacent St Clare Road and Fitzwalter Road in recent years, most of them revealed no significant archaeological horizons (CAT Report 99, 136, 195, 225, 250, 258, 267, 334, 455, 568, 1004). However, two Roman urned cremation burials were identified during a watching brief at 12 St Clare Road (CAT Report 582). Excavation at 20 St Clare Road revealed a post-medieval boundary ditch and post-medieval/modern pits (CAT Report 832), and a watching brief at 1 St Clare Road earlier this year revealed two early Roman pits, a post-medieval pit and a modern pit (CAT Report 959). Also carried out this year, evaluation and excavation at 19 St Clare Road (CAT Report 958 and 1009) revealed four Roman ditches, a pit and a possible grave and excavation and monitoring at High Trees, St Clare Drive (CAT Report 1008) revealed Roman ditches, pits and postholes representing a largely agricultural landscape.

4 Results (Figs 2-3)

All groundworks were carried out by the contractor under archaeological supervision. No significant archaeological features or finds were exposed.

Front extension

The foundation trenches for the extension measured 7.5m long by 0.5m wide and 1m deep. The trenches were excavated through modern topsoil (L1, c 0.17-0.2m thick) and a dark yellow/brown loamy sandy-silt subsoil (L2, c 0.3m thick) onto natural sand (L3). A modern service trench was identified.

An additional drainage trench was excavated measuring 7.2m long, 0.5m wide and 0.65m deep. It was excavated through the driveway (*c* 0.3m thick rubble) onto L2.

Rear extension

The foundation trenches for the extension measured 9.5m long by 0.5m wide and 1m deep. The trenches were excavated through cement for paving slabs (c 0.1m thick) onto modern topsoil (L1, c 0.1m thick) and a dark yellow/brown loamy sandy-silt subsoil (L2, c 0.3-0.4m thick) which sealed natural sands (L3).





Photographs 1-2 Foundation trench, looking SE and drainage trench, looking NE

5 Finds

There were no archaeological finds.

6 Discussion

Despite being located in an area of archaeological importance, no significant archaeological features or horizons were exposed during groundworks.

7 Acknowledgements

CAT thanks Ross Carroll for commissioning and funding the work. The project was managed by C Lister and carried out by N Rayner. Figures were prepared by L Pooley and E Holloway. The project was monitored for CBCPS by Jess Tipper.

8 References

Note: all CAT reports, except for DBAs, are available online in PDF format at http://cat.essex.ac.uk

| Brown, D | 2007 | Archaeological Archives: A guide to best practice in creation, compilation, transfer and curation |
|----------------|------|---|
| CAR 9 | 1993 | Colchester Archaeological Report 9: Excavations of Roman and later cemeteries, churches and monastic sites in Colchester, 1971-85 by N Crummy, P Crummy & C Crossan |
| CAR 11 | 1995 | Colchester Archaeological Report 11: Camulodunum 2, by C F C Hawkes & P Crummy |
| CAT | 2014 | Health & Safety Policy |
| CAT | 2016 | Written Scheme of Investigation (WSI) for continuous archaeological recording at 1 Alton Drive, Colchester, Essex, CO3 3ST |
| CAT Report 99 | 2000 | Report on an archaeological watching brief at 1a St Clare Road, Colchester: October 2000 |
| CAT Report 136 | 2001 | An archaeological watching brief at 14 St Clare Road, Colchester, Essex: April 2001 |
| CAT Report 195 | 2002 | An archaeological watching brief at 10 St Clare Road, Colchester, Essex: June 2002 |
| CAT Report 225 | 2003 | An archaeological excavation at 1 St Clare Road, Colchester, Essex: March 2003. |
| CAT Report 250 | 2003 | An archaeological evaluation at 30 St Clare Road, Colchester, Essex: November 2003 |
| CAT Report 258 | 2004 | Report on a negative watching brief at 24 Fitzwalter Road, Colchester, Essex: December 2003 |
| CAT Report 267 | 2004 | Report on a negative watching brief at Lexden Tumulus, 30 Fitzwalter Road, Colchester, Essex: November 2003-March 2004 |
| CAT Report 334 | 2005 | Report on a negative watching brief at 36 Fitzwalter Road, Colchester, Essex: July 2005 |
| CAT Report 455 | 2008 | Report on a negative watching brief at 1 St Clare Road, Colchester, Essex: January 2008. |
| CAT Report 568 | 2010 | Watching brief at 30 St Clare Road, Colchester, Essex: September 2010 |
| CAT Report 582 | 2010 | An archaeological watching brief at 12 St Clare Road, Colchester, Essex: November 2010 |
| CAT Report 745 | 2013 | A Roman cemetery east of Lexden Dyke: archaeological evaluation by trial-trenching at 'High Trees', St Clare Road, Colchester, Essex: December 2013 |
| CAT Report 832 | 2015 | Archaeological strip, map and recording on land adjacent to 20 St Clare Road, Colchester, Essex: March 2015 |
| CAT Report 958 | 2016 | Archaeological evaluation at 19 St Clare Road, Colchester, Essex, CO3 3SZ: May 2016 |
| CAT Report 959 | 2016 | Archaeological monitoring and recording at 1 St Clare Road, Colchester, Essex, CO3 3SZ: May 2016 |
| | | |

| CAT Report 1004 CAT Report 1008 | 2016 2016 | Archaeological monitoring and recording at 2 St Clare Road, Colchester, Essex, CO3 3SZ: August 2016 Archaeological monitoring and excavation at 'High Trees', St |
|---------------------------------|------------------------|---|
| CAT Report 1009 | 2016 2016 | Clare Drive, Colchester, Essex, CO3 3TA: February-July 2016 Archaeological excavation at 19 St Clare Road, Colchester, Essex, CO3 3SZ: July 2016 Brief for continuous archaeological recording at 1 Alton Drive, |
| CIfA CIfA | 2016 2014a 2014b | Colchester, Essex, CO3 3ST Standard and Guidance for an archaeological watching brief Standard and guidance for the collection, documentation, |
| Crummy, P | 1997 | conservation and research of archaeological materials City of victory, the story of Colchester, Britain's first Roman town |
| DCLG English Heritage | 2012 2006 | National Planning Policy Framework Management of Research Projects in the Historic Environment (MoRPHE) |
| Foster, J | 1986 | The Lexden Tumulus: a reappraisal of an Iron Age burial from Colchester, Essex', <i>BAR</i> , British Series, 156 |
| Gurney, D | 2003 | Standards for field archaeology in the East of England. East Anglian Archaeology Occasional Papers 14 (EAA 14). |
| Hawkes, C & Hull, M | 1947 | Camulodunum, first report on the excavations at Colchester 1930-39, RRCSAL 14 |
| Hull, M Medlycott, M | 1958 2011 | Roman Colchester, RRCSAL 20 Research and archaeology revisited: A revised framework for the East of England. East Anglian Archaeology Occasional Papers 24 (EAA 24) |

9 Abbreviations and glossary

CAT Colchester Archaeological Trust

CBCPS Colchester Borough Council Planning Services

CBM brick/tile (ceramic building material)
CHER Colchester Historic Environment Record
ClfA Chartered Institute for Archaeologists

context specific location of finds on an archaeological site

feature (F) an identifiable thing like a pit, a wall, a drain: can contain 'contexts'

layer (L) distinct or distinguishable deposit of soil modern distinguishable deposit of soil period from c AD 1800 to the present

natural geological deposit undisturbed by human activity

post-medieval from Henry VIII to c AD 1800
Roman the period from AD 43 to c AD 410
UAD Urban Archaeological Database
WSI Written Scheme of Investigation

10 Contents of archive

Finds: n/a

Paper and digital record

One A4 document wallet containing:

The report (CAT Report 1046)

CBCPS Evaluation Brief, CAT Written Scheme of Investigation

Original site record (Feature and layer sheets, Finds record, plans)

Site digital photos and log, Architectural plans, Attendance register, Risk assessment

11 Archive deposition

The paper and digital archive is currently held by the Colchester Archaeological Trust at Roman Circus House, Roman Circus Walk, Colchester, Essex, CO2 7GZ, but will be permanently deposited with Colchester Museum under accession code COLEM: 2016.117.

© Colchester Archaeological Trust 2016

Distribution list

Ross Carroll Jess Tipper, Colchester Borough Council Planning Services Essex Historic Environment Record



Colchester Archaeological Trust

Roman Circus House, Roman Circus Walk, Colchester, Essex, CO2 7GZ

tel.: 01206 501785 email: lp@catuk.org

Checked by: Philip Crummy Date: 7.12.2016

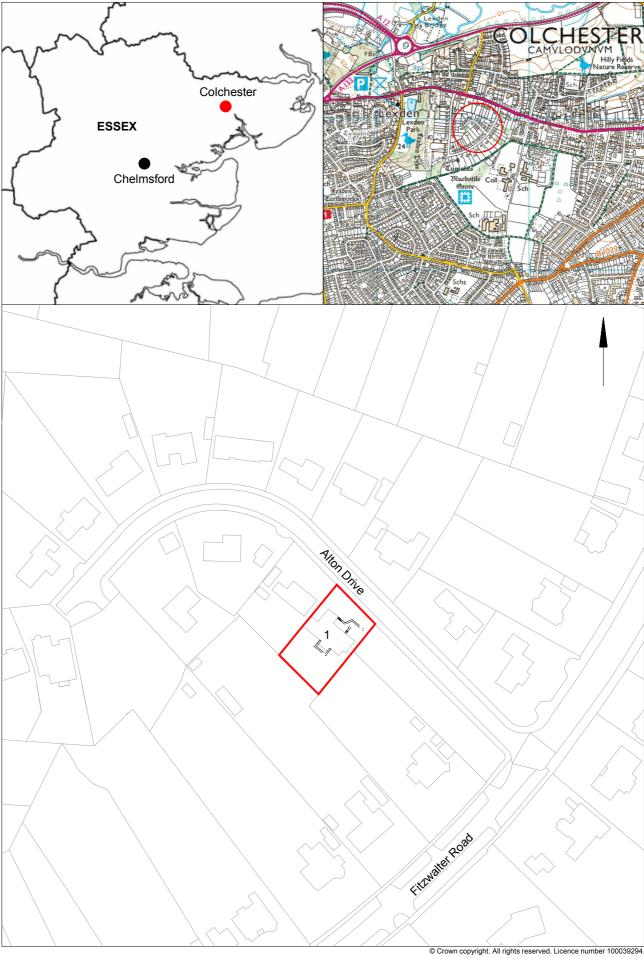


Fig 1 Site location.






Fig 3 Representative section.

Essex Historic Environment Record/ Essex Archaeology and History

Summary sheet

| Address: 1 Alton Drive, Colchester, Essex, CO3 3ST | | | | |
|---|--|--|--|--|
| Parish: Colchester | District: Colchester | | | |
| NGR: TL 9857 2410 (centre) | Site code: CAT project ref.: 16/11j UAD ref: ECC3902 OASIS ref: colchest3-269710 | | | |
| Type of work: Monitoring and recording | Site director/group: Colchester Archaeological Trust | | | |
| | 9 | | | |
| Date of work: 1st-5th December 2016 | Size of area investigated: 0.05ha | | | |
| Location of curating museum: Colchester museum accession code COLEM: 2016.117 | Funding source: Owner | | | |
| Further seasons anticipated? | Related CHER/EHER number: | | | |
| Final report: CAT Report 1046 | | | | |
| Periods represented: Modern | | | | |
| Summary of fieldwork results: Archaeological monitoring and recording was carried out at 1 Alton Drive, Colchester, Essex during groundworks for the construction of front and rear extensions. Despite being located in an area of known Roman burials, no significant archaeological features or horizons were exposed. | | | | |
| Previous summaries/reports: None | | | | |
| CBC monitor: Jess Tipper | | | | |
| Keywords: – | Significance: – | | | |
| Author of summary: Laura Pooley | Date of summary: December 2016 | | | |

Written Scheme of Investigation (WSI) for continuous archaeological recording at 1 Alton Drive, Colchester, Essex, CO3 3ST

NGR: TL 9857 2410 (centre)

Planning reference: 160094

Client: Ross Carroll

Curating Museum: Colchester

Museum accession code: tbc

CHER code: tbc

CAT Project code: 16/11j OASIS ref.: colchest3-269710

Site Manager: Chris Lister

CBC Monitor: Jess Tipper

This WSI written: 24.11.2016



COLCHESTER ARCHAEOLOGICAL TRUST, Roman Circus House, Roman Circus Walk, Colchester, Essex, CO2 7GZ

tel: 01206 501785 email: lp@catuk.org

Site location and description

The development site is located 2.2km to the WSW of Colchester town centre at 1 Alton Drive, Colchester, Essex (Fig 1). Site centre is National Grid Reference TL 9857 2410.

Proposed work

Proposed work comprises the construction of front and rear extensions.

Archaeological background

The following archaeological background draws on the major published sources for Colchester archaeology (listed below), and also on the Colchester Historic Environment Record (CHER) and the Essex Historic Environment Record (EHER).

The development site is located in an area rich in archaeological remains. It lies within the Late Iron Age *oppidum* of Camulodunum, which was defined by a system of defensive dykes. One of these, Lexden Dyke, extends roughly north-south through Lexden Park 380m west of the development site (*CAR* 11, 34-45).

It is also situated towards the east of the Lexden cemetery (*CAR* **6**, 281; *CAR* **11**, 164-169). The core of the cemetery, measuring around 75m across with at least 27 cremation burials, lies approximately 200m west/southwest on St Clare Road and is of a Late Iron Age date (*ibid*). Later burials, 1st century BC to the 3rd century AD, were then more widely scattered throughout the area of St Clare Road, Fitzwalter Road and to the south of Lexden Road (*CAR* **11**, 164-9).

Approximately 250m to the southwest lies the Lexden Tumulus, an Iron Age barrow excavated in 1924 which produced a rich Belgic burial with the remains of funerary bronzes, gold and silver objects and a coin with the head of Augustus mounted as a medallion. Various pottery finds date the burial (a cremation) to just before the Roman conquest. The burial mound has variably thought to be that of *Addedomarus* (*CAR* 11, 85-94, Foster 1986) or Tasciovanus (Philip Crummy, pers comm).

CAT has undertaken a number of other fieldwork projects in the adjacent St Clare Road and Fitzwalter Road in recent years, most of them revealed no significant archaeological horizons (CAT Report 99, 136, 195, 225, 250, 258, 267, 334, 455, 568, 1004). However, two Roman urned cremation burials were identified during a watching brief at 12 St Clare Road (CAT Report 582). Excavation at 20 St Clare Road revealed a post-medieval boundary ditch and post-medieval/modern pits (CAT Report 832), and a watching brief at 1 St Clare Road earlier this year revealed two early Roman pits, a post-medieval pit and a modern pit (CAT Report 959). Also carried out this year, evaluation and excavation at 19 St Clare Road (CAT Report 958 and 1009) revealed four Roman ditches, a pit and a possible grave and excavation and monitoring at High Trees, St Clare Drive (CAT Report 1008) revealed Roman ditches, pits and postholes representing a largely agricultural landscape.

Planning background

A planning application was made to Colchester Borough Council in January 2016 (application no. 160094) proposing the construction of front and rear extensions.

As the site lies within a scheduled monument and is an area highlighted by the EHER / CHER as having a high potential for archaeological deposits, an archaeological condition was recommended by the Colchester Borough Council Archaeological Advisor (CBCAA). The recommended archaeological condition is based on the guidance given in the *National Planning Policy Framework* (DCLG 2012).

Requirement for work

The required archaeological work is for continuous archaeological monitoring and recording of all groundworks. Details are given in a Project Brief written by CBCAA (CBC 2016).

Specifically:

The monitoring and recording is being undertaken to identify and record any surviving archaeological deposits that may exist on site.

If unexpected remains are encountered the CBCAA will be informed immediately. Amendments to the brief may be required to ensure adequate provision for archaeological recording. This could include the need for archaeological excavation of parts of the site which would otherwise be damaged or destroyed.

General methodology

All work carried out by CAT will be in accordance with:

- professional standards of the Chartered Institute for Archaeologists, including its Code of Conduct (CIfA 2014a, b)
- Standards and Frameworks published by East Anglian Archaeology (Gurney 2003, Medlycott 2011)
- relevant Health & Safety guidelines and requirements (CAT 2014)
- the Project Briefs issued by the CBCAA (CBC 2016).

Professional CAT field archaeologists will undertake all specified archaeological work, for which they will be suitably experienced and qualified.

Notification of the supervisor/project manager's name and the start date for the project will be provided to CBCAA one week before start of work.

Unless it is the responsibility of other site contractors, CAT will study mains service locations and avoid damage to these.

At the start of work (immediately before fieldwork commences) an OASIS online record http://ads.ahds.ac.uk/project/oasis/ will be initiated and key fields completed on Details, Location and Creators forms. At the end of the project all parts of the OASIS online form will be completed for submission to EHER. This will include an uploaded .PDF version of the entire report.

A project or site code will be sought from the curating museum. This code will be used to identify the project archive when it is deposited at the curating museum.

Staffing

The number of field staff for this project is estimated as follows: One CAT officer for the duration of the groundworks.

Monitoring methodology

There will be sufficient on-site attendance by CAT staff to maintain a watch on all contractors' ground works to record, excavate or sample (as necessary) any archaeological features or deposits.

All topsoil removal and ground reduction will be done with a toothless bucket.

If archaeological features or deposits are uncovered, time will be allowed for these to be planned and recorded.

If any features or deposits uncovered are to be destroyed by the proposed development, time will be allowed for these features to be excavated by hand. This includes a 50% sample of discrete features (pits, etc) and 10% of linear features (ditches, etc).

Fast hand-excavation techniques involving (for instance) picks, forks and mattocks will not be used on complex stratigraphy.

A metal detector will be used to examine spoil heaps, and the finds recovered.

Individual records of excavated contexts, layers, features or deposits will be entered on proforma record sheets. Registers will be compiled of finds, small finds and soil samples.

All features and layers or other significant deposits will be planned, and their profiles or sections recorded. The normal scale will be site plans at 1:20 and sections at 1:10, unless circumstances indicate that other scales would be appropriate.

Site surveying

Normal scale for archaeological site plans and sections is 1:20 and 1:10 respectively, unless circumstances indicate that other scales would be more appropriate.

The site grid will be tied into the National Grid. Corners of excavation areas and trenches will be located by NGR coordinates.

Environmental sampling policy

CAT has an arrangement with Val Fryer/Lisa Gray whereby any potentially rich environmental layers or features will be appropriately sampled as a matter of course, but only if they are datable. CAT staff will process samples and the flots sent to Val Fryer/Lisa Gray for reporting. If any complex or outstanding deposits are encountered, VF/LG will be asked onto site to advise. EH Regional Adviser is available for further advice.

Human remains

CAT follows the policy of leaving human remains *in situ* unless there is a clear indication that the remains are in danger of being compromised as a result of their exposure. If circumstances indicated it were prudent or necessary to remove remains from the site during the monitoring, the following criteria would be applied; if it is clear from their position, context, depth, or other factors that the remains are ancient, then normal procedure is to apply to the Department of Justice for a licence to remove them. In that case, conditions laid down by the license will be followed. If it seems that the remains are not ancient, then the coroner, the client, and CBCAA will be informed, and any advice and/or instruction from the coroner will be followed.

Photographic record

Will include both general and feature-specific photographs, the latter with scale and north arrow. A photo register giving context number, details, and direction of shot will be prepared on site, and included in site archive.

Finds

All significant finds will be retained.

All finds, where appropriate, will be washed and marked with site code and context number.

Stephen Benfield (CAT) normally writes our finds reports. Some categories of finds are automatically referred to other CAT specialists:

animal bones (small groups): Pip Parmenter

flints: Adam Wightman

or to outside specialists:

small finds, metalwork, coins, etc: Pip Parmenter

animal bones (large groups) and human remains: Julie Curl (Sylvanus)

environmental processing and reporting: Val Fryer / Lisa Gray

conservation of finds: staff at Colchester Museum

Other specialists whose opinion can be sought on large or complex groups include:

Roman brick/tile: Ernest Black Roman glass: Hilary Cool Prehistoric pottery: Paul Sealey Other: EH Regional Adviser in Archaeological Science (East of England).

All finds of potential treasure will be removed to a safe place, and the coroner informed immediately, in accordance with the rules of the Treasure Act 1996. The definition of treasure is given in pages 3-5 of the Code of Practice of the above act. This refers primarily to gold or silver objects.

Requirements for conservation and storage of finds will be agreed with the appropriate museum prior to the start of work, and confirmed to CBCAA.

Results

Notification will be given to CBCAA when the fieldwork has been completed.

An appropriate archive will be prepared to minimum acceptable standards outlined in *Management of Research Projects in the Historic Environment* (English Heritage 2006).

The report will be submitted within 6 months of the end of fieldwork, with a copy supplied to CBCAA as a PDF.

The report will contain:

- Location plan of groundworks. At least two corners of which will be given 10 figure grid references.
- Section/s drawings showing depth of deposits from present ground level with Ordnance Datum, vertical and horizontal scale.
- Archaeological methodology and detailed results including a suitable conclusion and discussion and results referring to Regional Research Frameworks (Medlycott 2011).
- · All specialist reports or assessments
- · A concise non-technical summary of the project results.

An EHER summary sheet will also be completed within four weeks and supplied to CBCAA.

Results will be published, to at least a summary level (i.e. round-up in *Essex Archaeology & History*) in the year following the archaeological field work. An allowance will be made in the project costs for the report to be published in an adequately peer reviewed journal or monograph series

Archive deposition

It is a policy of Colchester Borough Council that the integrity of the site archive be maintained (i.e. all finds and records should be properly curated by a single organisation), with the archive available for public consultation. To achieve this desired aim it is assumed that the full archive will be deposited in Colchester Museums *unless otherwise agreed in advance*. (A full *copy* of the archive shall in any case be deposited).

By accepting this WSI, the client agrees to deposit the archive, including all artefacts, at Colchester & Ipswich Museum.

The requirements for archive storage will be agreed with the curating museum.

If the finds are to remain with the landowner, a full copy of the archive will be housed with the curating museum.

The archive will be deposited with Colchester & Ipswich Museum within 3 months of the completion of the final publication report, with a summary of the contents of the archive supplied to CBCAA.

Monitoring

CBCAA will be responsible for monitoring progress and standards throughout the project, and will be kept regularly informed during fieldwork, post-excavation and publication stages.

Notification of the start of work will be given to CBCAA one week in advance of its commencement.

Any variations in this WSI will be agreed with CBCAA prior to them being carried out.

CBCAA will be notified when the fieldwork is complete.

The involvement of CBCAA shall be acknowledged in any report or publication generated by this project.

References

| Brown, D | 2007 | Archaeological Archives: A guide to best practice in creation, compilation, |
|-------------------|-------|---|
| D.O, D | 2007 | transfer and curation |
| CAR 9 | 1993 | Colchester Archaeological Report 9: Excavations of Roman and later |
| | | cemeteries, churches and monastic sites in Colchester, 1971-85 by N |
| 04544 | 1005 | Crummy, P Crummy & C Crossan |
| CAR 11 | 1995 | Colchester Archaeological Report 11: Camulodunum 2, by C |
| CAT | 2014 | F C Hawkes & P Crummy |
| CAT Report | 2000 | Health & Safety Policy Report on an archaeological watching brief at 1a St Clare Road, Colchester: |
| 99 | 2000 | October 2000 |
| CAT Report | 2001 | An archaeological watching brief at 14 St Clare Road, Colchester, Essex: April |
| 136 | 2001 | 2001 |
| CAT Report | 2002 | An archaeological watching brief at 10 St Clare Road, Colchester, Essex: |
| 195 | | June 2002 |
| CAT Report | 2003 | An archaeological excavation at 1 St Clare Road, Colchester, Essex: March |
| 225 | | 2003. |
| CAT Report | 2003 | An archaeological evaluation at 30 St Clare Road, Colchester, Essex: |
| 250 | 0004 | November 2003 |
| CAT Report | 2004 | Report on a negative watching brief at 24 Fitzwalter Road, Colchester, Essex: |
| 258 CAT Report | 2004 | December 2003 Report on a negative watching brief at Lexden Tumulus, 30 Fitzwalter Road, |
| 267 | 2004 | Colchester, Essex: November 2003-March 2004 |
| CAT Report | 2005 | Report on a negative watching brief at 36 Fitzwalter Road, Colchester, Essex: |
| 334 | 2003 | July 2005 |
| CAT Report | 2008 | Report on a negative watching brief at 1 St Clare Road, Colchester, Essex: |
| 455 | | January 2008. |
| CAT Report | 2010 | Watching brief at 30 St Clare Road, Colchester, Essex: September 2010 |
| 568 | | |
| CAT Report | 2010 | An archaeological watching brief at 12 St Clare Road, Colchester, Essex: |
| 582 | | November 2010 |
| CAT Report 745 | 2013 | A Roman cemetery east of Lexden Dyke: archaeological evaluation by trial- |
| CAT Report | 2015 | trenching at 'High Trees', St Clare Road, Colchester, Essex: December 2013 Archaeological strip, map and recording on land adjacent to 20 St Clare |
| 832 | 2013 | Road, Colchester, Essex: March 2015 |
| CAT Report | 2016 | Archaeological evaluation at 19 St Clare Road, Colchester, Essex, CO3 3SZ: |
| 958 | | May 2016 |
| CAT Report | 2016 | Archaeological monitoring and recording at 1 St Clare Road, Colchester, |
| 959 | | Essex, CO3 3SZ: May 2016 |
| CAT Report | 2016 | Archaeological monitoring and recording at 2 St Clare Road, Colchester, |
| 1004 | | Essex, CO3 3SZ: August 2016 |
| CAT Report | 2016 | Archaeological monitoring and excavation at 'High Trees', St Clare Drive, |
| 1008 | 0010 | Colchester, Essex, CO3 3TA: February-July 2016 |
| CAT Report | 2016 | Archaeological excavation at 19 St Clare Road, Colchester, Essex, CO3 3SZ: |
| 1009 CBC | 2016 | July 2016 Brief for continuous archaeological recording at 1 Alton Drive, Colchester, |
| ОВО | 2010 | Essex, CO3 3ST |
| ClfA | 2014a | Standard and Guidance for an archaeological watching brief |
| ClfA | 2014b | Standard and guidance for the collection, documentation, conservation and |
| | | research of archaeological materials |
| Crummy, P | 1997 | City of victory, the story of Colchester, Britain's first Roman town |
| DCLG | 2012 | National Planning Policy Framework |
| English | 2006 | Management of Research Projects in the Historic Environment (MoRPHE) |
| Heritage | | |
| Foster, J | 1986 | 'The Lexden Tumulus: a reappraisal of an Iron Age burial from Colchester, |

| | | Essex', BAR, British Series, 156 |
|------------------------|------|---|
| Gurney, D | 2003 | Standards for field archaeology in the East of England. East Anglian Archaeology Occasional Papers 14 (EAA 14). |
| Hawkes, C & Hull, M | 1947 | Camulodunum, first report on the excavations at Colchester 1930-39, RRCSAL 14 |
| Hull, M | 1958 | Roman Colchester, RRCSAL 20 |
| Medlycott, M | 2011 | Research and archaeology revisited: A revised framework for the East of England. East Anglian Archaeology Occasional Papers 24 (EAA 24) |

L Pooley



Colchester Archaeological Trust Roman Circus House Roman Circus Walk Colchester Essex CO2 2GZ

tel: 01206 501785 email: <u>lp@catuk.org</u>

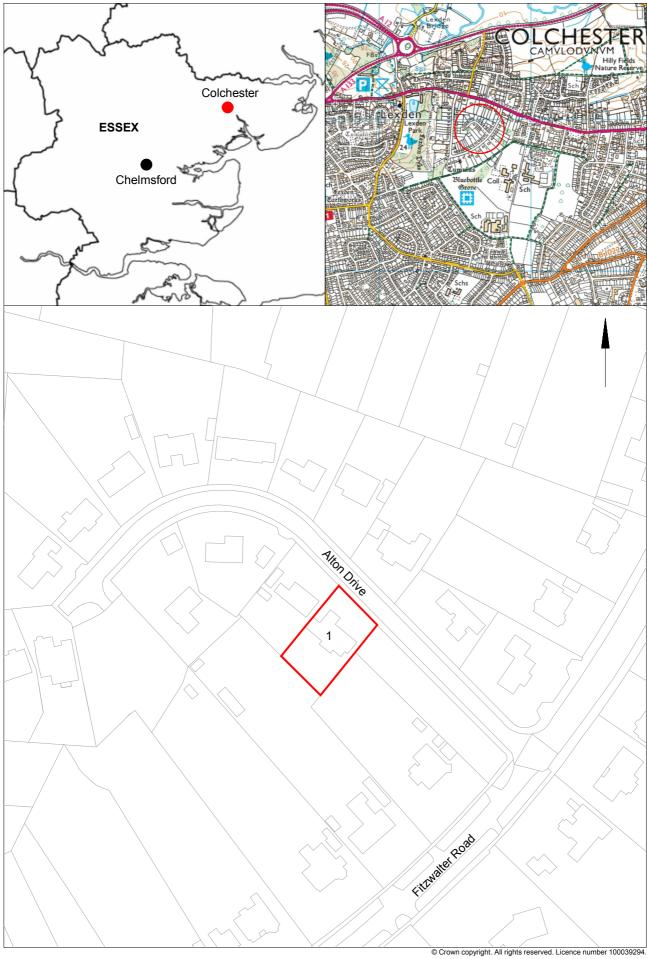


Fig 1 Site location.

OASIS DATA COLLECTION FORM: England

List of Projects | Manage Projects | Search Projects | New project | Change your details | HER coverage | Change country | Log out

Printable version

OASIS ID: colchest3-269710

Project details

Project name Archaeological monitoring and recording at 1 Alton Drive, Colchester, Essex, CO3 3ST

Short description of the project

Archaeological monitoring and recording was carried out at 1 Alton Drive, Colchester, Essex during groundworks for the construction of front and rear extensions. Despite being

Essex during groundworks for the construction of front and rear extensions. Despite being located in an area of known Roman burials, no significant archaeological features or

horizons were exposed.

Project dates Start: 01-12-2016 End: 05-12-2016

Previous/future work

No / Not known

Any associated

16/11j - Contracting Unit No.

project reference

codes

Any associated project reference

iated 160094 - Planning Application No.

Any associated project reference codes

COLEM: 2016.117 - Museum accession ID

Any associated project reference

ECC3902 - HER event no.

project reference codes

Type of project Recording project

Site status None

Current Land use Residential 1 - General Residential

Monument type N/A None Significant Finds N/A None

Investigation type "Watching Brief"

Prompt Planning condition

Project location

Country England

Site location ESSEX COLCHESTER COLCHESTER 1 Alton Drive

Postcode CO3 3ST

Study area 0.05 Square metres

Site coordinates TL 9857 2410 51.879528283978 0.885311693453 51 52 46 N 000 53 07 E Point

Project creators

Name of Organisation

Colchester Archaeological Trust

Project brief originator

CBC Archaeological Officer

Project design originator

Laura Pooley

Project

Chris Lister

director/manager

Project supervisor Nigel Rayner

Type of

Owner

sponsor/funding

body

Project archives

Physical Archive

No

Exists?

Digital Archive recipient

Colchester Museum

Digital Archive ID

COLEM: 2016.117

Digital Contents

"none"

Digital Media available

"Images raster / digital photography", "Survey"

Paper Archive

Colchester Museum

recipient

Paper Archive ID COLEM: 2016.117

Paper Contents "none"

Paper Media available

"Miscellaneous Material", "Photograph", "Plan", "Report", "Section"

Project bibliography 1

Grey literature (unpublished document/manuscript)

Publication type

Title Archaeological monitoring and recording at 1 Alton Drive, Colchester, Essex, CO3 3ST:

December 2016

Author(s)/Editor(s) Pooley, L.

Other

CAT Report 1046

bibliographic details

Date 2016

Issuer or publisher Colchester Archaeological Trust

Place of issue or

Colchester

publication

Description A4 ringbound loose leaf

URL http://cat.essex.ac.uk/all-reports.html

Entered by Laura Pooley (Ip@catuk.org)

Entered on 7 December 2016

OASIS:

Please e-mail Historic England for OASIS help and advice © ADS 1996-2012 Created by Jo Gilham and Jen Mitcham, email Last modified Wednesday 9 May 2012 Cite only: http://www.oasis.ac.uk/form/print.cfm?id=270635 for this page