Archaeological evaluation at Curved Roof House, Stanway Green, Stanway, Colchester, Essex, CO3 0RA

January 2020



by Dr Elliott Hicks

figures by Chris Lister, Elliott Hicks and Sarah Carter

fieldwork by Adam Wightman with Sarah Carter

commissioned by Lee Crosby

NGR: TL 96166 23264 (centre) Planning ref.: 191197 CAT project ref.: 20/01e ECC code: ECC4422

OASIS ref.: colchest3-380194



Colchester Archaeological Trust

Roman Circus House, Roman Circus Walk, Colchester, Essex, CO2 7GZ

tel.: 01206 501785 email: <u>eh2@catuk.org</u>

CAT Report 1511 January 2020

Contents

| 1 | Summary | 1 |
|----|----------------------------|---|
| 2 | Introduction | 1 |
| 3 | Archaeological background | 1 |
| 4 | Aim | 3 |
| 5 | Results | 3 |
| 6 | Finds | 3 |
| 7 | Conclusion | 3 |
| 8 | Acknowledgements | 4 |
| 9 | References | 4 |
| 10 | Abbreviations and glossary | 5 |
| 11 | Contents of archive | 5 |
| 12 | Archive deposition | 5 |
| | | |

Figures after p6

CAT wsi

OASIS summary sheet

List of photographs, maps and figures

Cover: working shot

| Photograph 1 | Trench shot, looking north northeast | 3 |
|-------------------------|--|---|
| Мар 1 | Extract of the general map of Colchester showing the locations of earthworks and excavations discussed in CAR 11 | 2 |
| Fig 1 Fig 2 Fig 3 | Site location Results Feature and representative sections | |

1 Summary

An archaeological evaluation (one trial-trench) was carried out at Curved Roof House, Stanway Green, Stanway, Colchester, Essex in advance of the construction of a new dwelling with an attached cartlodge. Despite being located in an archaeologically-significant area, no archaeological remains were uncovered at the site.

2 Introduction (Fig 1)

This is the report for an archaeological evaluation at Curved Roof House, Stanway Green, Stanway, Colchester, Essex which was carried out during 23rd January 2020. The work was commissioned by Lee Crosby in advance of the construction of a new dwelling and was carried out by Colchester Archaeological Trust (CAT).

As the site lies within an area highlighted by the EHER/CHER as having a high potential for archaeological deposits, an archaeological condition was recommended by the Colchester Borough Council Archaeological Advisor (CBCAA). This recommendation was for an archaeological evaluation by trial-trenching and was based on the guidance given in the *National Planning Policy Framework* (MHCLG 2019).

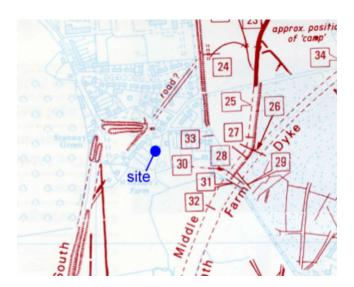
All archaeological work was carried out in accordance with a *Brief for a Trial Trenched Evaluation*, detailing the required archaeological work, written by Jess Tipper (CBCAA 2020), and a written scheme of investigation (WSI) prepared by CAT in response to the brief and agreed with ECCPS (CAT 2019).

In addition to the brief and WSI, all fieldwork and reporting was done in accordance with English Heritage's *Management of Research Projects in the Historic Environment* (*MoRPHE*) (English Heritage 2006), and with *Standards for field archaeology in the East of England* (EAA **14** and **24**). This report mirrors standards and practices contained in the Institute for Archaeologists' *Standard and guidance for archaeological evaluation* (CIfA 2014a) and *Standard and guidance for the collection, documentation, conservation and research of archaeological materials* (CIfA 2014b).

3 Archaeological background

The following archaeological background is based on the Colchester Archaeological Trust report archive and the Colchester Historic Environment Records (ECC and MCC numbers) accessible via the Colchester Heritage Explorer (www.colchesterheritage.co.uk):

The proposed development is situated within an area of archaeological significance. It lies adjacent to Gryme's Dyke (Scheduled Ancient Monument NHLE no. 1019992, MCC7464 & MCC7465). The Colchester dykes and earthworks are among the most important prehistoric monuments in Britain. They define the extent of the pre-Roman 'proto-town' (or oppidum in Latin) of Camulodunum. Camulodunum was the capital and home of Cunobelin, who was arguably of the most important leader in Britain in the decades leading up to the Roman invasion of AD 43. There have been several studies of and excavations on the dykes, which are described fully in the two principal reference works: Camulodunum, by CFC Hawkes and MR Hull (1947), and Camulodunum 2, Colchester Archaeological Report 11 (CAR 11), by CFC Hawkes and Philip Crummy (1995).



Map 1 Extract of the general map of Colchester showing the locations of earthworks and excavations discussed in *CAR* **11** (fig 6.1)

Gryme's Dyke is the outermost, longest and latest of all the dykes on the western side of the town. Gryme's Dyke faced westwards and took the form of a deep V-shaped ditch with a steep earth bank behind it. The dyke can be be divided into three distinct sections on topographical grounds, i.e. Gryme's Dyke North, South and Middle (*CAR* 11, 27-9). The dyke survives for much of its length as a visible but badly damaged and denuded earthwork. The current site is located adjacent to an area named in *CAR* 11 as Gryme's Dyke Middle.

To the immediate south and southeast of the site is the nationally important Late Iron Age and Roman complex at Gosbecks (Scheduled Monument NHLE no. 1002180; MCC7470) which is known from aerial photographs, geophysical surveys, and excavations (Hull 1958, 259-71; *CAR* 11, 95-105; CAT Reports 30, 45 & 127). Archaeological remains at Gosbecks include: dykes, droveways and field systems; a large enclosure which is possibly Cunobelin's farmstead (MCC7044); a small Roman fort of probable Claudian date (MCC7472); a Romano-British temple (MCC2849), surrounded by a monumental portico (MCC7043); a Roman theatre (MCC2831); a Roman watermain, possibly leading to a bath-house (MCC2903); and a road leading to the walled Roman town (MCC2529). Many of these remains are located within Gosbecks Archaeological Park.

To the west and southwest, CAT have carried out a number of evaluations and excavations in advance of development around Fiveways Fruit Farm on both sides of Dyers Road (CAT Reports 493, 506, 996, 1042, 1070 & 1221). An excavation in 2015 revealed extensive Middle Iron Age settlement (mid 4th to late 1st century BC) comprising of two interlinked enclosed farmsteads and associated field system with stock control enclosures. Small-scale Neolithic, Bronze Age and Early Iron Age activity was evidenced by worked flints and pottery sherds recovered from tree-throws and pits. Field boundary ditches, pits and tree-throws representing medieval, post-medieval and modern agricultural activity were also found across the site (CAT Report 1070).

Just to the south of the Fiveways investigations CAT excavated the Stanway Quarry élite burial site. The Stanway élite burial site was excavated between 1987 and 2003 prior to the extraction of sands and gravel aggregates (CHER MCC8095). Five enclosures were recorded: an Iron Age farmstead and four Late Iron Age funerary enclosures of high status individuals of the Catuvellaunian family. The remains of two wooden chambers richly adorned with finds including pottery, weapons and game boards known as the 'Warriors burial' and the 'Doctor's burial' are nationally recognised for their significance (Crummy et al, 2007).

The site is also located within Stanway Green, a historic common area (MCC9142) which abuts Lexden/Stanway Heath (MCC9143-4).

4 Aim

The aims of the archaeological evaluation were to record the extent of any surviving archaeological deposits and to assess the archaeological potential of the site to allow the CBCAA to determine if further investigation is required.

5 Results (Figs 2-3)

One trial-trench, 10m long by 1.8m wide, was machine-excavated under the supervision of a CAT archaeologist. It was dug through modern topsoil (L1, 0.25-0.29m thick, soft, moist medium grey/brown silty-loam) and subsoil (L2, c 0.13-0.17m soft, moist light grey ground sandy-silt) onto natural (L5, firm, moist orange/brown sand with frequent gravel).

Natural feature F1 was excavated.



Photograph 1 Trench shot – looking north northeast

6 Finds

There were no finds.

7 Conclusion

Despite being located in an area rich in significant archaeological remains, no archaeological features were uncovered.

8 Acknowledgements

CAT thanks Lee Crosby for commissioning and funding the work. The project was managed by C Lister, fieldwork was carried out by A Wightman with S Carter. Figures are by C Lister, E Hicks and S Carter. The project was monitored for Colchester Borough Council by Jess Tipper.

9 References

Note: all CAT reports, except for DBAs, are available online in PDF format at http://cat.essex.ac.uk

| Brown, D | 2011 | Archaeological Archives: A guide to best practice in creation, compilation, transfer and curation |
|--------------------------|-------|---|
| CAR 11 | 1995 | Colchester Archaeological Report 11: Camulodunum 2, by C F |
| CAT | 2016 | C Hawkes & P Crummy Colchester Archaeological Trust Finds Retention Policy, by S Benfield |
| CAT | 2019 | Health & Safety Policy |
| CAT Report 30 | 1998 | Gosbecks Archaeological Park, Colchester: an archaeological evaluation of the north-west area, by S Benfield |
| CAT Report 45 | 1999 | Excavation at Gosbecks Archaeological Park: July-August 1999, by C Austin |
| CAT Report 127 | 2008 | Excavations of Late Iron Age and Roman features and a Roman road north of Gosbecks Archaeological Park, |
| | | Colchester, Essex 1995-1996, by S Benfield |
| CAT Report 493 | 2009 | An archaeological evaluation at Fiveways Fruit Farm, Dyer's Road, Stanway, Colchester, Essex: September-October 2008, |
| OAT D 1 500 | 0000 | by B Holloway & H Brooks |
| CAT Report 506 | 2009 | A desk-based assessment of the archaeological remains on and around a proposed development site at Stanway, |
| | | Colchester, Essex: March 2009, by H Brooks |
| CAT Report 996 | 1996 | A desk-based assessment of the archaeological remains on |
| • | | and around a site at Fiveways Fruit Farm, Stanway, Essex, by |
| | | H Brooks |
| CAT Report | 2016 | Archaeological evaluation on Phase 1 land at Fiveways Fruit |
| 1042 | | Farm, Dyer's Road, Stanway, Essex, CO3 0QR: November |
| CAT Depart | 2019 | 2016, by L Pooley |
| CAT Report 1070 | 2019 | Middle Iron Age farmsteads: Archaeological excavation on land at Fiveways Fruit Farm, Dyers Road, Stanway, Essex, CO3 |
| 1070 | | OQR: May-December 2015, by P Parmenter, A Wightman & L |
| | | Pooley |
| CAT Report | 2018 | Archaeological excavation on Phase 1 land at Fiveways Fruit |
| 1221 | | Farm, Stanway, Essex – January 2018, by L Pooley |
| Crummy, C et al | 2007 | Stanway: an elite burial site at Camulodunum (Britannia |
| CDCA A | 2040 | Monograph Series 24) |
| CBCAA | 2019 | Brief for an Archaeological Evaluation at Curved Roof House, Stanway Green, Stanway, Co3 0RA, by J Tipper |
| CIfA | 2014a | Standard and Guidance for archaeological evaluation |
| CIfA | 2014b | Standard and guidance for the collection, documentation, |
| | | conservation and research of archaeological materials |
| East Anglian | 2015 | Advice note for Post Excavation Assessment |
| Archaeology | | |
| Gurney, D | 2003 | Standards for field archaeology in the East of England. East |
| Historia England | 2006 | Anglian Archaeology Occasional Papers 14 (EAA 14) |
| Historic England (HE) | 2006 | Management of Research Projects in the Historic Environment (MoRPHE) |
| Historic England (HE) | 2015a | Digital Image capture and File Storage: Guidelines for best practice, by S Cole & P Backhouse |
| Historic England (HE) | 2015b | Management of Research Projects in the Historic Environment (MoRPHE) |
| Historic England (HE) | 2018 | The Role of the Human Osteologist in an Archaeological Fieldwork Project, by S Mays, M Brickley & J Sidell |
| Medlycott, M | 2011 | Research and archaeology revisited: A revised framework for |
| ·· , ··· | | the East of England. East Anglian Archaeology Occasional |
| | | Papers 24 (EAA 24) |

MHCLG 2019 National Planning Policy Framework. Ministry of Housing,

Communities and Local Government

10 Abbreviations and glossary

Bronze Age period from c 2500 – 700 BC CAT Colchester Archaeological Trust

CBCAA Colchester Borough Council Archaeological Advisor

CHER Colchester Historic Environment Record ClfA Chartered Institute for Archaeologists

context specific location of finds on an archaeological site

EHER Essex Historic Environment Record

feature (F) an identifiable thing like a pit, a wall, a drain: can contain 'contexts'

Iron Age period from 700 BC to Roman invasion of AD 43 layer (L) distinct or distinguishable deposit (layer) of material

medieval period from AD 1066 to c 1500 modern period from c AD 1800 to the present

natural geological deposit undisturbed by human activity

Neolithic period from c 4000 – 2500 BC NGR National Grid Reference

OASIS Online AccesS to the Index of Archaeological InvestigationS,

http://oasis.ac.uk/pages/wiki/Main

post-medieval from c AD 1500 to c 1800

prehistoric pre-Roman

Roman the period from AD 43 to c AD 410

section (abbreviation sx or Sx) vertical slice through feature/s or layer/s

wsi written scheme of investigation

11 Contents of archive

Finds: n/a
Paper record

One A4 document wallet containing:

The report (CAT Report 1511)

CBC evaluation brief, CAT written scheme of investigation

Original site record (sections)
Site digital photos and log

Digital record

The report (CAT Report 1511)

CBC evaluation brief, CAT written scheme of investigation

Site digital photographs, thumbnails and log

Graphic files Survey data

12 Archive deposition

The paper and digital archive is currently held by the Colchester Archaeological Trust at Roman Circus House, Roman Circus Walk, Colchester, Essex CO2 7GZ, but will be permanently deposited with Colchester Museum under project reference no. ECC4422.

© Colchester Archaeological Trust 2020

Distribution list:

Lee Crosby Jess Tipper, Colchester Borough Council Planning Services Essex Historic Environment Record



Colchester Archaeological Trust

Roman Circus House, Roman Circus Walk, Colchester, Essex, CO2 7GZ

tel.: 01206 501785 email: eh2@catuk.org

Checked by: Philip Crummy Date: 03.02.2020

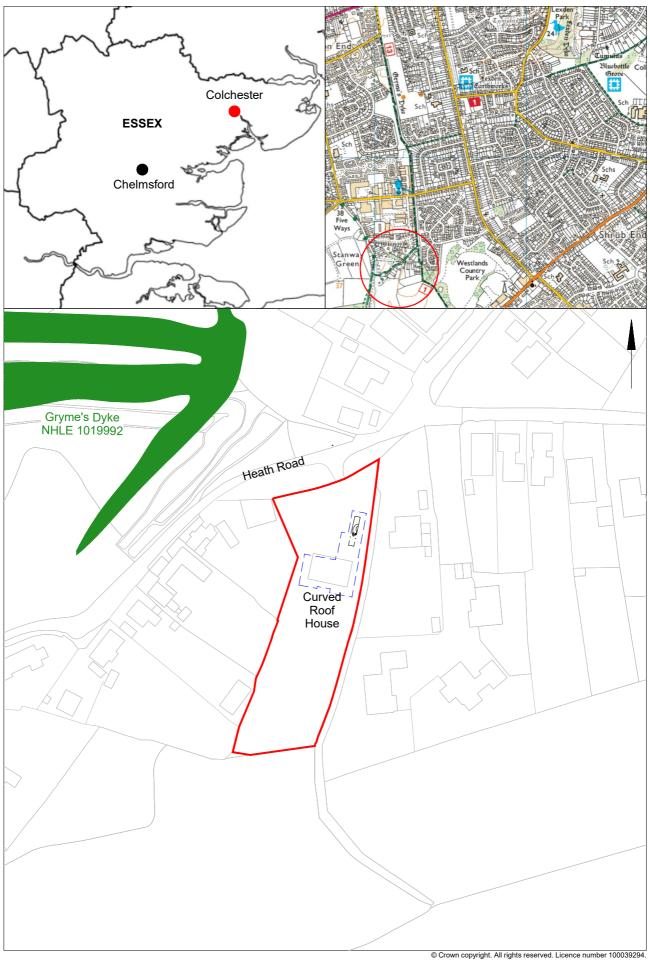


Fig 1 Site location and trench layout in relation to the proposed development (dashed blue line).

0 50 m

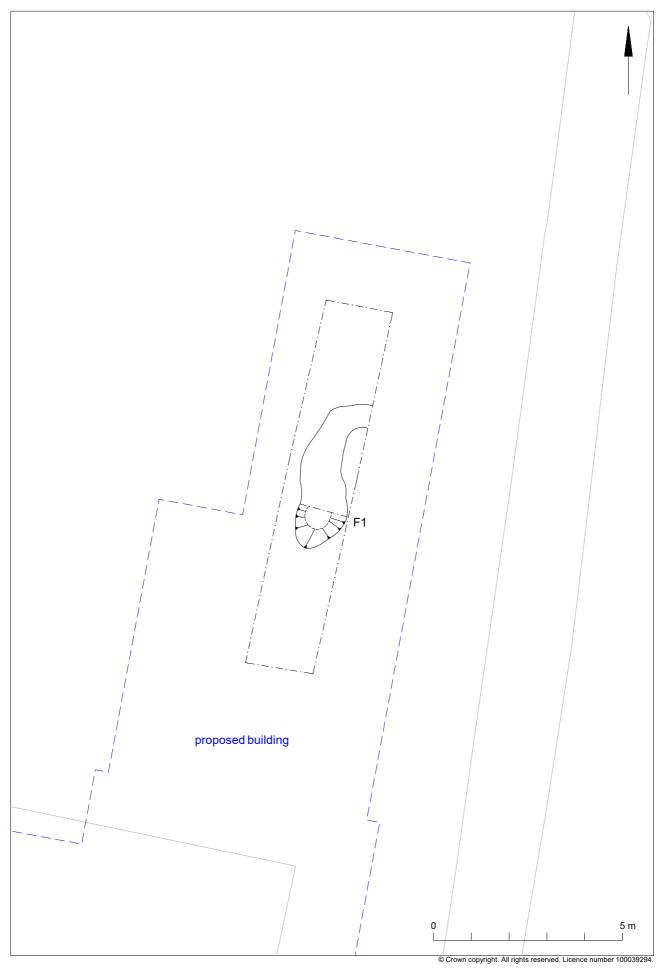


Fig 2 Results.

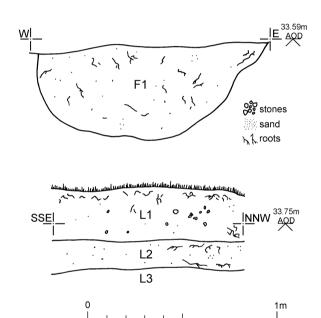


Fig 3 Feature and representative sections.

Essex Historic Environment Record/ Essex Archaeology and History

Summary sheet

| Address: Curved Roof House, Stanway Green, Stanway, Colchester, Essex, CO3 0RA | | |
|--|---------------------------------|--|
| · · · | | |
| Parish: Colchester | District: Colchester | |
| NGR: TL 96166 23264 (centre) | Site code: | |
| | CAT project ref.: 20/01e | |
| | CHER ref: ECC4422 | |
| | OASIS ref: colchest3-380194 | |
| Type of work: | Site director/group: | |
| Evaluation | Colchester Archaeological Trust | |
| Date of work: | Size of area investigated: | |
| 23rd January 2020 | 0.24ha | |
| Location of curating museum: | Funding source: | |
| Colchester museum | Developer | |
| Further seasons anticipated? | Related CHER/SMR number: | |
| Not known | CHER MCC2529, MCC2831, MCC2849, | |
| | MCC2903, MCC7043, MCC7044, | |
| | MCC7464, MCC7465, MCC7470, | |
| | MCC7472, MCC8095, MCC9142, | |
| Final vanauti CAT Danart 1511 | MCC9143, MCC9144 | |
| Final report: CAT Report 1511 | | |
| Periods represented: - | | |
| Summary of fieldwork results: | | |
| An archaeological evaluation (one trial-trench | | |
| Stanway Green, Stanway, Colchester, Essex in advance of the construction of a new | | |
| dwelling with an attached cartlodge. Despite being located in an archaeologically- | | |
| significant area, no archaeological remains were uncovered at the site. | | |
| Previous summaries/reports: None | | |
| CBC monitor: Jess Tipper | | |
| Keywords: - | Significance: - | |
| Author of summary: | Date of summary: | |
| Dr Elliott Hicks | January 2020 | |
| | | |

Written Scheme of Investigation (WSI) for an archaeological evaluation at Curved Roof House, Stanway Green, Stanway, Colchester, Essex, CO3 0RA.

NGR: TL 96166 23264 (centre)

District: Colchester

Planning reference: 191197

Commissioned by and on behalf of: Lee Crosby

Curating museum: Colchester

CHER project code: ECC4422

CAT project code: 2020/01e

Oasis project ID: colchest3-380194

Site manager: Chris Lister

CBC monitor: Jess Tipper

This WSI written: 10/01/2020



COLCHESTER ARCHAEOLOGICAL TRUST, Roman Circus House, Roman Circus Walk, Colchester, Essex, CO2 7GZ

tel: 01206 501785 email: eh@catuk.org

Site location and description

The proposed development site is located at Curved Roof House, Stanway Green, Stanway, Colchester, Essex, CO3 0RA (Fig 1). The site is centred on National Grid Reference (NGR) TL 96166 23264.

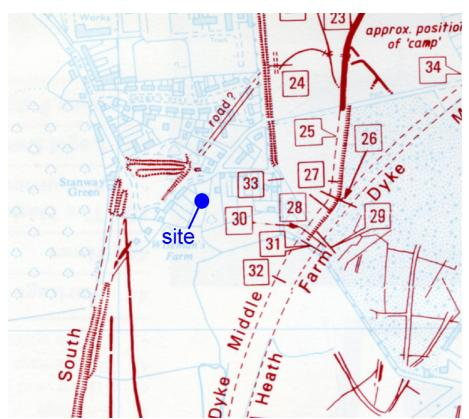
Proposed work

The development comprises the demolition of the wxisting dwelling to be replaced with a five-bedroomed dwelling with attached cartlodge and any associated groundworks.

Archaeological background

The following archaeological background is based on the Colchester Archaeological Trust report archive and the Colchester Historic Environment Records (ECC and MCC numbers) accessible via the Colchester Heritage Explorer (www.colchesterheritage.co.uk)):

The proposed development is situated within an area of archaeological significance. It lies adjacent to Gryme's Dyke (Scheduled Ancient Monument NHLE no. 1019992, MCC7464 & MCC7465). The Colchester dykes and earthworks are among the most important prehistoric monuments in Britain. They define the extent of the pre-Roman 'proto-town' (or *oppidum* in Latin) of *Camulodunum*. *Camulodunum* was the capital and home of Cunobelin, who was arguably of the most important leader in Britain in the decades leading up to the Roman invasion of AD 43. There have been several studies of and excavations on the dykes, which are described fully in the two principal reference works: *Camulodunum*, by CFC Hawkes and MR Hull (1947), and *Camulodunum 2, Colchester Archaeological Report* 11 (*CAR* 11), by CFC Hawkes and Philip Crummy (1995).



Map 1: Extract of the general map of Colchester showing the locations of earthworks and excavations discussed in *CAR* **11** (Fig 6.1), current site is labelled blue.

Gryme's dyke is the outermost, longest and latest of all the dykes on the western side of the town. Gryme's Dyke faced westwards and took the form of a deep V-shaped ditch with a steep earth bank behind it. The dyke can be be divided into three distinct sections on

topographical grounds, i.e. Gryme's Dyke North, South and Middle (*CAR* **11**, 27-9) The dyke survives for much of its length as a visible but badly damaged and denuded earthwork The current site is located adjacent to an area named in *CAR* **11** as Grymes Dyke Middle.

To the immediate south/southeast of the site is the nationally important Late Iron Age and Roman complex at Gosbecks (Scheduled Monument NHLE no. 1002180; MCC7470) which is known from aerial photographs, geophysical surveys, and excavations (Hull 1958, 259-71; CAR 11, 95-105; CAT Report 30, 45 and 127). Archaeological remains at Gosbecks include: dykes, droveways and field systems; a large enclosure (MCC7044), possibly Cunobelin's farmstead (MCC7044); a small Roman fort of probable Claudian date (MCC7472); a Romano-British temple (MCC2849), surrounded by a monumental portico (MCC7043); a Roman theatre (MCC2831); a Roman watermain, possibly leading to a bath-house (MCC2903); and a road leading to the walled Roman town (MCC2529). Many of these remains are located within Gosbecks Archaeological Park.

To the west/southwest CAT have carried out a number of evaluations and excavations in advance of development around Fiveways Fruit Farm on both sides of Dyers Road (CAT Reports 493, 506, 996, 1042, 1070 and 1221). An excavation in 2015 revealed extensive Middle Iron Age settlement (mid 4th to late 1st century BC) comprising two interlinked enclosed farmsteads and associated field system with stock control enclosures. Small-scale Neolithic, Bronze Age and Early Iron Age activity was evident in the form of worked flints and pottery sherds recovered from tree-throws and pits. Field boundary ditches, pits and tree-throws representing medieval, post-medieval and modern agricultural activity were also found across the site (CAT Report 1070).

Just to the south of the Fiveways investigations CAT excavated the Stanway Quarry élite burial site. The Stanway élite burial site was excavated between 1987 and 2003 prior to the extraction of sands and gravel aggregates (CHER MCC8095). Five enclosures were recorded included an Iron Age farmstead and four Late Iron Age funerary enclosures of high status individuals of the Catuvellaunian family. The remains of two wooden chambers richly adorned with finds including pottery, weapons and game boards known as the 'Warriors burial' and the 'Doctor's burial' are nationally recognised for their significance (Crummy *et al.*, 2007).

The site is also located within Stanway Green, a historic common area (MCC9142) which abutts onto Lexden/Stanway Heath (MCC9143-4).

Project background

A planning application was made to Colchester Borough Council in May 2019 (application No. 191197) for the *proposed new 5 bedroom house and cartlodge (revised plans)*.

As the site lies within an area highlighted by the CHER as having a high potential for archaeological deposits, an archaeological condition was recommended by the Colchester Borough Council Archaeological Advisor (CBCAA). The recommended archaeological condition is based on the guidance given in the National Planning Policy Framework (MHCLG 2019.

Requirement for work (Fig 1)

The required archaeological work was for an archaeological evaluation. Details are given in a Project Brief written by CBCAA (CBC 2019).

Specifically, a single trench (T1) 10m long by 1.8m wide will be excavated outside of the exisiting property (prior to demolition to below ground level), but within the are of the proposed dwelling.

The evaluation is required to enable the archaeological resource, both in quality and extent, to be accurately quantified. To:

- Identify the date, approximate form and purpose of any archaeological deposit, together with its likely extent, localised depth and quality of preservation.
- Evaluate the likely impact of past land uses, and the possible presence of masking colluvial/alluvial deposits.
- Establish the potential for the survival of environmental evidence
- Provide sufficient information to construct an archaeological conservation strategy, dealing with preservation, the recording of archaeological deposits, working practices, timetables and orders of cost.

The purpose of the trenches is to assess the archaeological potential of the site and to determine if further archaeological investigation is required. Decisions on the need for any further archaeological investigation before any groundworks commence and/or monitoring during groundworks will be made by the CBCAA on the basis of the results of the evaluation.

General methodology

All work carried out by CAT will be in accordance with:

- professional standards of the Chartered Institute for Archaeologists, including its Code of Conduct (CIfA 2014a, b)
- Standards and Frameworks published by East Anglian Archaeology (Gurney 2003, Medlycott 2011)
- relevant Health & Safety guidelines and requirements (CAT 2019)
- the Project Brief issued by the CBCAA (CBC 2019)

Professional CAT field archaeologists will undertake all specified archaeological work, for which they will be suitably experienced and qualified.

Notification of the supervisor/project manager's name and the start date for the project will be provided to CBCAA one week before start of work.

Unless it is the responsibility of other site contractors, CAT will study mains service locations and avoid damage to these.

At the start of work (immediately before fieldwork commences) an OASIS online record http://ads.ahds.ac.uk/project/oasis/ will be initiated and key fields completed on Details, Location and Creators forms. At the end of the project all parts of the OASIS online form will be completed for submission to CHER. This will include an uploaded .PDF version of the entire report.

A unique HER event number will be obtained from the CBCAA prior to the commencement of fieldwork. The curating museum will be notified of the details of the project and the event code, which will be used to identify the project archive when depositing at the end of the project.

Staffing

The number of field staff for this project is estimated as follows: One supervisor plus one archaeologist for one days.

In charge of day-to-day site work: Mark Baister.

Evaluation methodology

Where appropriate, modern overburden and any topsoil stripping/levelling will be performed using a mechanical excavator equipped with a toothless ditching bucket under the supervision and to the satisfaction of a professional archaeologist. If no archaeologically significant deposits are exposed, machine excavation will continue until natural subsoil is reached.

Where necessary, areas will be cleaned by hand to ensure the visibility of archaeological deposits.

If archaeological features or deposits are uncovered time will be allowed for these to be excavated, planned and recorded.

All features or deposits will be excavated by hand. This includes a 50% sample of discrete features (pits, etc), 10% of linear features (ditches, etc) in 1m wide sections, and 100% of complex structures/features.

Complex archaeological structures such as walls, kilns, ovens or burials will be carefully cleaned, planned and fully recorded, but where possible left *in situ*. Only if it can be demonstrated that the complex structure/feature is likely to be destroyed by groundworks will it be removed, or on the rare occasion where full excavation (or exhumation in the case of burials) is necessary to achieve the objectives of the evaluation.

Only if it can be demonstrated that the complex structure/feature is likely to be destroyed by groundworks will it be removed, or on the rare occasion where full excavation (or exhumation in the case of burials) is necessary to achieve the objectives of the evaluation.

Fast hand-excavation techniques involving (for instance) picks, forks and mattocks will not be used on complex stratigraphy.

A sondage will be excavated in each trench to test the stratigraphy of the site. This will occur in every trench unless it can be demonstrated that a feature excavated within a particular trench has clearly penetrated into natural.

A representative section will be drawn of each trench, to include ground level, the depth of machining within the trench and the depth of any sondages.

A metal detector will be used to examine the trench, contexts and spoil heaps, and the finds recovered.

Individual records of excavated contexts, layers, features or deposits will be entered on proforma record sheets. Registers will be compiled of finds, small finds and soil samples.

Site surveying

The evaluation trench and any features will be surveyed by Total Station or GPS, unless the particulars of the features indicate that manual planning techniques should be employed. Normal scale for archaeological site plans and sections is 1:20 and 1:10 respectively, unless circumstances indicate that other scales would be more appropriate.

The site grid will be tied into the National Grid. Corners of excavation areas will be located by NGR coordinates.

Environmental sampling policy

The number and range of samples collected will be adequate to determine the potential of the site, with particular focus on palaeoenvironmental remains including both biological remains (e.g. plants, small vertebrates) and small sized artefacts (e.g. smithing debris), and to provide information for sampling strategies on any future excavation. Samples will be collected for potential micromorphical and other pedological sedimentological analysis. Environmental bulk samples will be 40 litres in size (assuming context is large enough).

Sampling strategies will address questions of:

- the range of preservation types (charred, mineral-replaced, waterlogged), and their quality
- concentrations of macro-remains
- and differences in remains from undated and dated features
- variation between different feature types and areas of site

CAT has an arrangement with Val Fryer / Lisa Gray whereby any potentially rich environmental layers or features will be appropriately sampled as a matter of course. Trained CAT staff will process the samples and the flots will be sent to Val Fryer or Lisa Gray for analysis and reporting.

Should any complex, or otherwise outstanding deposits be encountered, VF or LG will be asked onto site to advise. Waterlogged 'organic' features will always be sampled. In all cases, the advice of VF/LG and/or the Historic England Regional Advisor in Archaeological Science (East of England) on sampling strategies for complex or waterlogged deposits will be followed, including the taking of monolith samples.

Human remains

CAT follows the policy of leaving human remains in situ unless there is a clear indication that the remains are in danger of being compromised as a result of their exposure or unless advised to do so by the project osteologist or CBCAA.

CBCAA will be notified immediately if any human remains are encountered during the evaluation.

If circumstances indicated it were prudent or necessary to remove remains from the site during the evaluation, the following criteria would be applied; if it is clear from their position, context, depth, or other factors that the remains are ancient, then normal procedure is to apply to the Department of Justice for a licence to remove them and seek advice from the project osteologist. Human remains removed from site for analysis this may involve radiocarbon dating (see finds section).

Following HE guidance (HE 2018) if the human remains are not to be lifted, the project osteologist should be available to record the human remain in situ (i.e. a site visit). Conditions laid down by the DoJ license will be followed. If it seems that the remains are not ancient, then the coroner, the client, and the CBCAA will be informed, and any advice and/or instruction from the coroner will be followed.

Photographic record

Will include both general and feature-specific photographs, the latter with scale and north arrow. A photo register giving context number, details, and direction of shot will be prepared on site, and included in site archive. Digital site photographs will be taken and archived as per Historic England guidelines (HE 2015a).

Finds

All significant finds will be retained.

All finds, where appropriate, will be washed and marked with site code and context number. CAT may use local volunteers to assist the CAT Finds Officer with this task.

Most of our finds reports are written internally by CAT Staff under the supervision and direction of Philip Crummy (Director) and Howard Brooks (Deputy Director). This includes specialist subjects such as:

<u>ceramic finds (pottery and ceramic building material)</u>: Matthew Loughton <u>animal bones</u>: Alec Wade (or Adam Wightman, small groups only) small finds, metalwork, coins, etc: Laura Pooley

non-ceramic bulk finds: Laura Pooley

flints: Adam Wightman

environmental processing: Bronagh Quinn

project osteologist (human remains): Meghan Seehra

or to outside specialists:

animal and human bone: Julie Curl (Sylvanus)

environmental assessment and analysis: Val Fryer / Lisa Gray

radiocarbon dating: SUERC Radiocarbon Dating Laboratory, Glasgow

conservation/x-ray: Laura Ratcliffe (LR Conservation) / Norfolk Museums Service,

Conservation and Design Services

Other specialists whose opinion can be sought on large or complex groups include:

flint: Hazel Martingell

<u>prehistoric pottery: Stephen Benfield / Nigel Brown / Paul Sealey Roman pottery: Stephen Benfield / Paul Sealey / Jo Mills / Val Rigby / </u>

Gwladys Monteil

Roman brick/tile: Ernest Black / Ian Betts (MOLA)

Roman glass: Hilary Cool small finds: Nina Crummy

other: EH Regional Adviser in Archaeological Science (East of England).

All finds of potential treasure will be removed to a safe place, and the coroner informed immediately, in accordance with the rules of the Treasure Act 1996. The definition of treasure is given in pages 3-5 of the Code of Practice of the above act. This refers primarily to gold or silver objects.

Requirements for conservation and storage of finds will be agreed with the appropriate museum prior to the start of work, and confirmed to CBCAA.

A contingency will be made in the budget for scientific assessment/analysis. This can include soil micromorphological assessment, absolute dating in the event that archaeomagnetic and/or (more probably) radiocarbon dating is required, if burning is encountered or human remains (in which case it might be necessary to lift a small sample for absolute dating). The Historic England Regional Science Advisor will be consulted for advice on this.

Post-excavation assessment

An updated post-excavation assessment (PXA) will be submitted within 2 months or at an alternatively agreed time with the ECCHEA. Post-excavation assessments and updated project designs will be prepared in accordance with Historic England principals of MoRPHE (HE 2006) and East Anglian Archaeology notes (2015). PXAs will include an assessment of the archaeological value of the results, and include a statement of significance for retention of artefacts, based on specialist advice, for retention or discard agreed with the depositing museum.

Where archaeological results do not warrant a post-excavation assessment then agreement will be sought from the ECCHEA to proceed straight to grey literature / publication.

Results

Notification will be given to CBCAA when the fieldwork has been completed

An appropriate archive will be prepared to minimum acceptable standards outlined in *Management of Research Projects in the Historic Environment* (HE 2015b).

The report will be submitted within 6 months of the end of fieldwork, with a copy supplied to CBCAA as a PDF.

The report will contain:

- Location plan of the groundworks in relation to the proposed development. At least two corners
 of the site will be given 10 figure grid references.
- Section/s drawings showing depth of deposits from present ground level with Ordnance Datum, vertical and horizontal scale.
- Archaeological methodology and detailed results including a suitable conclusion and discussion and results referring to Regional Research Frameworks (Medlycott 2011).
- All specialist reports or assessments
- A concise non-technical summary of the project results.
- An inventory of the archive and any statement of retention and discard strategy based on specialist advice. CAT has a non-site specific finds retention strategy approved by Colchester Museum (CAT 2016).

An EHER summary sheet will also be completed within four weeks and supplied to CBCAA.

Results will be published, to at least a summary level (i.e. round-up in *Essex Archaeology & History*) in the year following the archaeological field work. An allowance will be made in the project costs for the report to be published in an adequately peer reviewed journal or monograph series

Archive deposition

It is a policy of Colchester Borough Council that the integrity of the site archive be maintained (i.e. all finds and records should be properly curated by a single organisation), with the archive available for public consultation. To achieve this desired aim it is assumed that the full archive will be deposited in Colchester Museums *unless otherwise agreed in advance*. (A full *copy* of the archive shall in any case be deposited).

By accepting this WSI, the client agrees to deposit the archive, including all artefacts, at Colchester & Ipswich Museum.

The requirements for archive storage will be agreed with the curating museum. If the finds are to remain with the landowner, a full copy of the archive will be housed with the curating museum.

The archive will be deposited with Colchester & Ipswich Museum or an alternate repository (approved by COLEM and CBCAA) within 3 months of the completion of the final publication report, with a summary of the contents of the archive supplied to CBCAA. Digital archives will be curated with the Archaeology Data Service, or similar accredited digital archive repository, that safeguard the long-term curation of digital records. Prior to deposition CAT's data management plan (based on the official guidelines from the Digital Curation Centre [DCC 2013]) will ensure the integrity of the digital archive.

The CBCAA will be notified of the archiving timetable throughout the project and once deposition has occurred.

A digital / vector drawing of the site be given to the CBCAA for integration into the HER.

Monitoring

CBCAA will be responsible for monitoring progress and standards throughout the project, and will be kept regularly informed during fieldwork, post-excavation and publication stages.

Notification of the start of work will be given to CBCAA one week in advance of its commencement.

Any variations in this WSI will be agreed with CBCAA prior to them being carried out.

CBCAA will be notified when the fieldwork is complete.

The involvement of CBCAA shall be acknowledged in any report or publication generated by this project.

ReferencesNote: CAT reports, except for DBAs, are available online in PDF format at http://cat.essex.ac.uk

| Brown, D | 2011 | Archaeological Archives: A guide to best practice in creation, |
|-----------------------------|----------------|--|
| CAR 11 | 1995 | compilation, transfer and curation Colchester Archaeological Report 11 : Camulodunum 2, by C F C |
| CAT | 2016 | Hawkes and P Crummy Colchester Archaeological Trust Finds Retention Policy. By S |
| CAT | 2019 | Benfield Health & Safety Policy |
| CAT Report 30 | 1998 | Gosbecks Archaeological Park, Colchester: an archaeological evaluation of the north-west area. By S Benfield |
| CAT Report 45 | 1999 | Excavation at Gosbecks Archaeological Park: July-August 1999. |
| CAT Report 127 | 2008 | By C Austin Excavations of Late Iron Age and Roman features and a Roman road north of Gosbecks Archaeological Park, Colchester, Essex 1995-1996. By S Benfield |
| CAT Report 493 | 2009 | An archaeological evaluation at Fiveways Fruit Farm, Dyer's Road, Stanway, Colchester, Essex: September-October 2008 |
| CAT Report 506 | 2009 | A desk-based assessment of the archaeological remains on and around a proposed development site at Stanway, Colchester, Essex: March 2009 |
| CAT Report 996 | 1996 | A desk-based assessment of the archaeological remains on and around a site at Fiveways Fruit Farm, Stanway, Essex |
| CAT Report 1042 | 2016 | Archaeological evaluation on Phase 1 land at Fiveways Fruit Farm, Dyer's Road, Stanway, Essex, CO3 0QR: November 2016. |
| CAT Report 1070 | 2019 | Middle Iron Age farmsteads: Archaeological excavation on land at Fiveways Fruit Farm, Dyers Road, Stanway, Essex, CO3 0QR: |
| CAT Report 1221 | 2018 | May-December 2015. Archaeological excavation on Phase 1 land at Fiveways Fruit |
| Crummy, C et al | 2007 | Farm, Stanway, Essex – January 2018 Stanway: an elite burial site at Camulodunum. Britannia |
| CBCAA | 2019 | Monograph Series 24. Brief for an Archaeological Evaluation at Curved Roof House, Stanway Croon, Stanway Co. 2004, By L. Tipper |
| CIfA CIfA | 2014a 2014b | Stanway Green, Stanway, Co3 0RA. By J Tipper Standard and Guidance for archaeological evaluation Standard and guidance for the collection, documentation, conservation and research of archaeological materials |
| East Anglian Archaeology | 2015 | Advice note for Post Excavation Assessment |
| Gurney, D | 2003 | Standards for field archaeology in the East of England. East |
| Historic England (HE) | 2006 | Anglian Archaeology Occasional Papers 14 (EAA 14). Management of Research Projects in the Historic Environment (MoPHE) |
| Historic England (HE) | 2015a | Digital Image capture and File Storage: Guidelines for best practice. By S Cole & P Backhouse |
| Historic England (HE) | 2015b | Management of Research Projects in the Historic Environment (MoRPHE) |
| Historic England (HE) | 2018 | The Role of the Human Osteologist in an Archaeological Fieldwork Project. By S Mays, M Brickley and J Sidell |
| Medlycott, M | 2011 | Research and archaeology revisited: A revised framework for the East of England. East Anglian Archaeology Occasional Papers 24 (EAA 24) |
| MHCLG | 2019 | National Planning Policy Framework. Ministry of Housing, Communities and Local Government. |

E Holloway



Colchester Archaeological Trust, Roman Circus House, Roman Circus Walk, Colchester, Essex, CO2 2GZ

tel: 01206 501785 email: eh@catuk.org

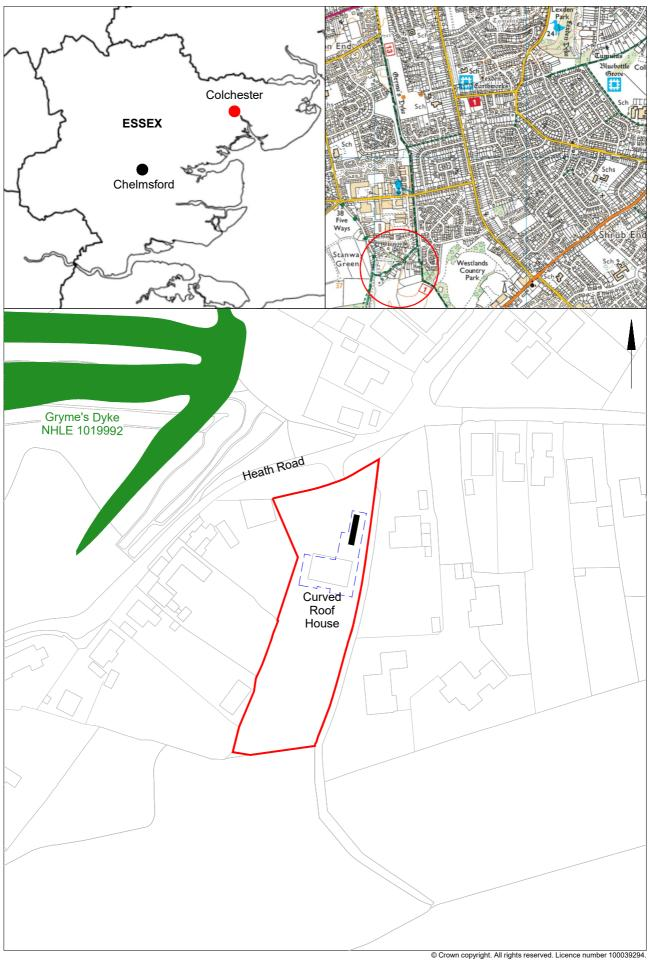


Fig 1 Site location and trench layout in relation to the proposed development (dashed blue line).

0 50 m

OASIS DATA COLLECTION FORM: England

List of Projects | Manage Projects | Search Projects | New project | Change your details | HER coverage | Change country | Log out

Printable version

OASIS ID: colchest3-380194

Project details

Project name An archaeological evaluation at Curved Roof House, Stanway Green, Colchester,

Essex, CO3 0RA.

Short description of

the project

An archaeological evaluation (one trial-trench) was carried out at Curved Roof House, Stanway Green, Stanway, Colchester, Essex in advance of the construction of a new dwelling with an attached cartlodge. Despite being located in an archaeologically-

significant area, no archaeological remains were uncovered at the site.

Project dates Start: 23-01-2020 End: 23-01-2020

Previous/future work No / Not known

Any associated project reference

codes

191197 - Planning Application No.

Any associated

project reference

codes

2020/01e - Contracting Unit No.

Any associated project reference

codes

ECC4422 - HER event no.

Type of project Field evaluation

Site status None

Current Land use Residential 1 - General Residential

Current Land use Other 5 - Garden

Monument type NATURAL FEATURE Uncertain

Methods & techniques "Targeted Trenches"

Development type Small-scale (e.g. single house, etc.)

Prompt National Planning Policy Framework - NPPF

Position in the planning process

After full determination (eg. As a condition)

Project location

Country England

Site location ESSEX COLCHESTER STANWAY Curved Roof House, Stanway Green, Stanway,

Colchester, Essex

Postcode CO3 0RA

1 of 3 03/02/2020, 14:44

OASIS FORM - Print view

Study area 0.24 Hectares

Site coordinates TL 96166 23264 51.872875239012 0.849952301648 51 52 22 N 000 50 59 E Point

Height OD / Depth Min: 33.08m Max: 33.57m

Project creators

Name of Organisation Colchester Archaeological Trust

Project brief originator CBC Archaeological Officer

Project design

originator

Emma Holloway

Project

director/manager

Chris Lister

Project supervisor Adam Wightman

Type of

sponsor/funding body

Name of sponsor/funding body

Mr L Crosby

Owner

Project archives

Physical Archive

Exists?

No

Digital Archive

recipient

Colchester Museum

Digital Archive ID ECC4422

Digital Media

available

"Images raster / digital photography", "Text"

Paper Archive

recipient

Colchester Museum

ECC4422 Paper Archive ID

Paper Media available "Photograph", "Report", "Section"

Project bibliography

Publication type

Grey literature (unpublished document/manuscript)

Archaeological monitoring at Curved Roof House, Stanway Green, Stanway,

Colchester, Essex, CO3 0RA: January 2020

Author(s)/Editor(s) Hicks, E.

Other bibliographic

details

Title

CAT Report 1511

Date 2020

Issuer or publisher Colchester Archaeological Trust

Place of issue or

publication

Colchester

Description A4 loose-leaf ring-bound

URL http://cat.essex.ac.uk

Entered by Dr Elliott Hicks (eh2@catuk.org)

2 of 3 03/02/2020, 14:44 Entered on 3 February 2020

OASIS:

Please e-mail Historic England for OASIS help and advice © ADS 1996-2012 Created by Jo Gilham and Jen Mitcham, email Last modified Wednesday 9 May 2012 Cite only: http://www.oasis.ac.uk/form/print.cfm?id=383583 for this page

Cookies Privacy Policy

3 of 3