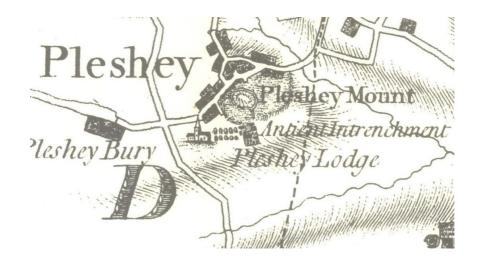
Archaeological monitoring at Mount Stores, The Street, Pleshey, Essex, CM3 1HE

February 2020



by Chris Lister

figures by Chris Lister and Sarah Carter fieldwork by Robin Mathieson

commissioned by Andrew Stevenson Associates on behalf of Mr & Mrs Gibb

NGR: TL 6645 1452 (centre)
Planning ref.: 19/00478/NMAT/1
CAT project ref.: 20/02n
ECC code: requested

Chelmsford Museum accession code: requested OASIS ref.: colchest3-388660



Colchester Archaeological Trust

Roman Circus House, Roman Circus Walk, Colchester, Essex, CO2 7GZ

tel.: 01206 501785 email: cl@catuk.org

CAT Report 1528 March 2020

Contents

8 9 10 11 12	Summary Introduction Archaeological background Aim Results Finds Discussion Acknowledgements References Abbreviations and glossary Contents of archive Archive deposition	1 1 1 1 2 2 2 2 2 2 3 3 3			
Appendix 1 Context list					
Figures					
OAS	OASIS summary sheet				

List of photographs and figures

Cover: extract from Chapman and André's map of Essex (1777)

Photograph 1	Trench for underground LPG tank looking south-west	2
Fig 1 Fig 2 Fig 3	Site location Results Representative section	

1 Summary

Archaeological monitoring was carried out at Mount Stores, The Street, Pleshey, Essex during excavations for the installation of an underground LPG tank. Despite being located in an archaeologically-sensitive area, no significant archaeological deposits or material were observed during this work.

2 Introduction (Fig 1)

This is the archive report for archaeological monitoring at Mount Stores, The Street, Pleshey, Essex which was carried out on 28th February 2020. The work was commissioned by Andrew Stevenson Associates on behalf of Mr & Mrs Gibb and comprised the excavation of a trench for an underground LPG tank. The work was undertaken by Colchester Archaeological Trust (CAT).

In response to consultation with Essex County Council Place Services (ECCPS), Historic Environment Advisor Alison Bennett advised that in order to establish the archaeological implications of this application, the applicant should be required to commission a scheme of archaeological investigation in accordance with the *National Planning Policy Framework* (MHCLG 2019).

Due to time constraints and the limited scope of the works all archaeological work was carried out in accordance with verbal instructions from Alison Bennett and without written scheme of investigation (WSI). All work was, however, carried out in accordance to standard monitoring practices.

All fieldwork and reporting was done in accordance with English Heritage's Management of Research Projects in the Historic Environment (MoRPHE) (English Heritage 2006), and with Standards for field archaeology in the East of England (EAA 14 and 24). This report mirrors standards and practices contained in the Institute for Archaeologists' Standard and guidance for archaeological field excavation (CIfA 2014a) and Standard and guidance for the collection, documentation, conservation and research of archaeological materials (CIfA 2014b).

3 Archaeological background

The following archaeological background draws on the Essex Historic Environment Record (EHER) held at Essex County Council, County Hall, Chelmsford, Essex (accessible to the public via http://www.heritagegateway.org.uk.

The site is located in the garden of Mount Stores, a Grade II listed 18th-century timber-framed and plastered house, part of which was in use as a shop in the 20th century, hence the name (NHLE 1265041). The property is located immediately to the north-west of the adjacent to the enclosure earthwork of the scheduled area of Pleshey Castle and town enclosure (SM EX22 HA 1002191 EHER 1126). Pleshey Castle is a good example of a motte and bailey type of earthwork built in the 12th century with an unusually well-preserved town enclosure. The castle was slighted in 1157-8 but refortified in 1167. Only a short length of the north bailey remains, its line possibly marked by Back Lane. As the site lies within the medieval town enclosure, there is a high potential for archaeological finds and features relating to the medieval and post-medieval settlement.

4 Aim

Archaeological monitoring was undertaken to record any archaeological deposits which would have been disturbed by the groundworks.

5 Results (Figs 2-3)

On 28th February 2020 in heavy rain, a CAT archaeologist monitored the excavation of a 3.9m by 1.8m rectangular trench for an underground LPG tank.

After the turf was removed two layers were recorded. A 0.42m thick layer of sandy silt topsoil (L1) overlay a natural layer of silty clay (L2). L1 contained peg tile, modern bottle glass and white china. L2 was removed across the trench to a depth of 0.05m in order to confirm that was indeed natural geology and not an archaeological deposit. As the composition of L2 remained consistent and was devoid of artefacts it was concluded that this was natural and that further excavation under archaeological supervision was not necessary.



Photograph 1 Trench for underground LPG tank - looking south-west

6 Finds

Peg tile fragments, modern bottle glass and white china were observed within L1 but were not retained for post-excavation analysis.

7 Discussion

Groundworks at this site revealed no significant archaeological contexts.

8 Acknowledgements

CAT thanks Andrew Stevenson Associates for commissioning and funding the work. The project was managed by C Lister, fieldwork was carried out by R Mathieson. Figures are by C Lister and S Carter. The project was monitored for ECCPS by Alison Bennett.

9 References

Note: all CAT reports, except for DBAs, are available online in PDF format at http://cat.essex.ac.uk

Brown, N & 2000 Research and Archaeology: A Framework for the Eastern Counties

Glazebrook, J		Research agenda and strategy. East Anglian Archaeology
		Occasional Paper 8 (EAA 8)
CAT	2019	Health & Safety Policy
CIfA	2014a	Standard and Guidance for archaeological evaluation
CIfA	2014b	Standard and guidance for the collection, documentation,
		conservation and research of archaeological materials
Gurney, D	2003	Standards for field archaeology in the East of England. East Anglian
		Archaeology Occasional Papers 14 (EAA 14).
Historic	2015	Management of Research Projects in the Historic Environment
England		(MoRPHE)
Medlycott, M	2011a	Pleshey Historic Town Assessment Report
Medlycott, M	2011b	Research and archaeology revisited: A revised framework for the
		East of England. East Anglian Archaeology Occasional Papers 24
		(EAA 24)
MHCLG	2019	National Planning Policy Framework. Ministry of Housing,
		Communities and Local Government.

10 Abbreviations and glossary

CAT Colchester Archaeological Trust
CBM ceramic building material, ie brick/tile
ClfA Chartered Institute for Archaeologists

context a single unit of excavation, which is often referred to numerically, and can be

any feature, layer or find

ECCHEA Essex County Council Historic Environment Advisor

ECCPS Essex County Council Place Services
EHER Essex Historic Environment Record

feature (F) an identifiable thing like a pit, a wall, a drain: can contain 'contexts'

layer (L) distinct or distinguishable deposit (layer) of material

LPG Liquid Propane Gas

medieval period from AD 1066 to c 1500 modern period from c AD 1800 to the present

natural geological deposit undisturbed by human activity

NGR National Grid Reference

OASIS Online AccesS to the Index of Archaeological InvestigationS,

http://oasis.ac.uk/pages/wiki/Main_

post-medieval from c AD 1500 to c 1800

section (abbreviation sx or Sx) vertical slice through feature/s or layer/s

wsi written scheme of investigation

11 Contents of archive

Finds: n/a
Paper record

One A4 document wallet containing: The report (CAT Report 1528) Original site records (sections/plans) Photographic thumbails and log Inked sections

Digital record

The report (CAT Report 1528)

Photographs, photographic thumbnails and log

Graphics files Survey data

12 Archive deposition

The paper and digital archive is currently held by the Colchester Archaeological Trust at Roman Circus House, Roman Circus Walk, Colchester, Essex CO2 7GZ, but will be permanently deposited with Chelmsford Museum under accession code: requested

© Colchester Archaeological Trust 2020

Distribution list:

Andrew Stevenson Associates ECC Place Services Historic Environment Advisor Essex Historic Environment Record, Essex County Council



Colchester Archaeological Trust

Roman Circus House, Roman Circus Walk, Colchester, Essex, CO2 7GZ

tel.: 01206 501785 email: <u>eh2@catuk.org</u>

Checked by: Philip Crummy

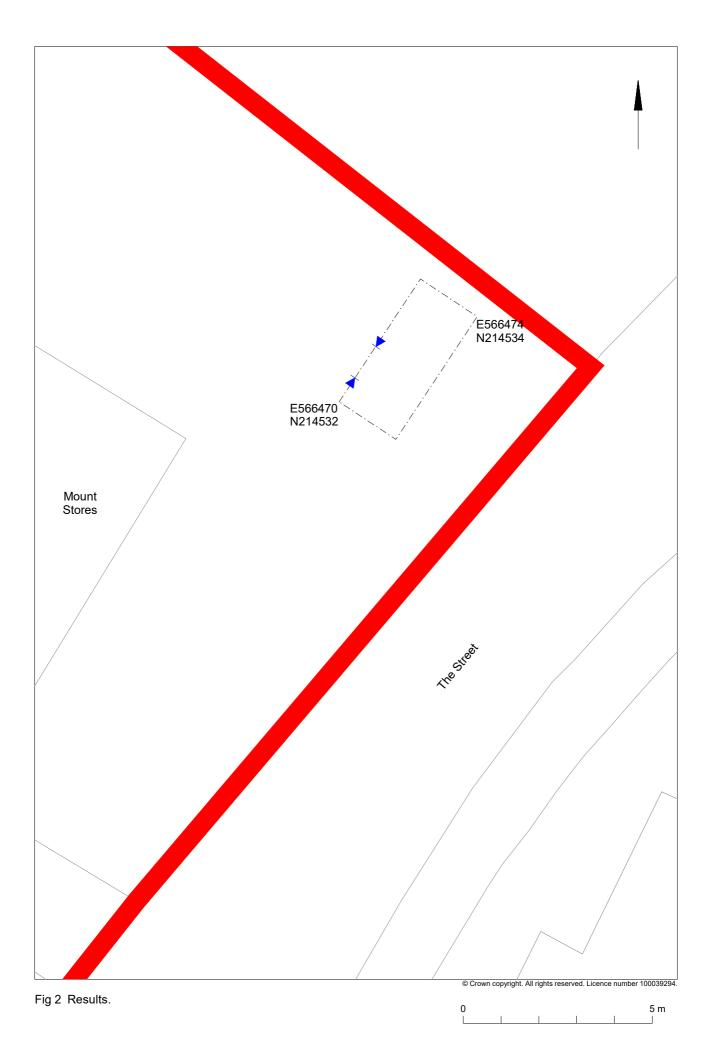
Date: 12.02.2020

Appendix 1 Context list

Context number	Finds number	Feature / layer type	Description	Date
L1	-	Topsoil	Soft, damp, dark brownish/black sandy-silt	Modern
L2	-	Natural subsoil	Firm, damp, medium yellowy/brown silty clay with chalk flecking	-



Fig 1 Site location.



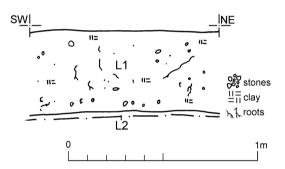


Fig 3 Representative section.

OASIS DATA COLLECTION FORM: England

List of Projects | Manage Projects | Search Projects | New project | Change your details | HER coverage | Change country |

Printable version

OASIS ID: colchest3-388660

Project details

Project name Archaeological monitoring at Mount Stores, The Street, Pleshey, Essex CM3 1HE - February 2020

Short description of the project

Archaeological monitoring was carried out at Mount Stores, The Street, Pleshey, Essex during excavations for the installation of an underground LPG tank. Despite being located in an

archaeologically-sensitive area, no significant archaeological deposits or material were observed

during this work.

Project dates

Start: 28-02-2020 End: 28-02-2020

Previous/future

work

No / No

Any associated

project reference

20/02n - Contracting Unit No.

codes

Type of project Recording project Site status Conservation Area Other 5 - Garden Current Land use Monument type **NONE None** Significant Finds **NONE None**

Investigation type "Watching Brief" Planning condition Prompt

Project location

Country England

Site location ESSEX CHELMSFORD PLESHEY Mount Stores, Pleshey

Postcode CM3 1HE

Study area 7 Square metres

Site coordinates TL 6645 1452 51.804019435883 0.414473519054 51 48 14 N 000 24 52 E Point

Project creators

Name of Organisation Colchester Archaeological Trust

Project brief originator

none

Project design

none

originator Project

Chris Lister

director/manager

Project supervisor Robin Mathieson

Type of

Name of

Owner

sponsor/funding

body

Mr & Mrs Gibb

sponsor/funding body

https://oasis.ac.uk/form/print.cfm

Project archives

Physical Archive

No

Exists?

Digital Archive

recipient

Chelmsford Museum

Digital Contents

nts "other"

Digital Media

"Ima

available

"Images raster / digital photography","Text"

Paper Archive recipient

Chelmsford Museum

Paper Contents

"other"

Paper Media available

"Drawing","Photograph","Report","Section"

Project bibliography 1

Grey literature (unpublished document/manuscript)

Publication type

Title Archaeological monitoring at Mount Stores, The Street, Pleshey, Essex CM3 1HE - February 2020

Author(s)/Editor(s) Lister, C

Other CAT Report 1528

bibliographic details

Date 2020

Issuer or

Colchester Archaeological Trust

publisher

Place of issue or

publication

Colchester

Description Comb-bound A4 booklet

URL http://cat.essex.ac.uk/all-reports.html

Entered by Chris Lister (cl@catuk.org)

Entered on 12 March 2020

OASIS:

Please e-mail Historic England for OASIS help and advice

© ADS 1996-2012 Created by Jo Gilham and Jen Mitcham, email Last modified Wednesday 9 May 2012

Cite only: http://www.oasis.ac.uk/form/print.cfm for this page

Cookies Privacy Policy