

Colchester Archaeological Trust

Roman Circus House, Roman Circus Walk, Colchester, Essex, CO2 7GZ *Tel.*: 01206 501785 *Email.*: services@catuk.org

| CAT Report 1793 Archaeological monitoring at 27 Oaks Drive, Colchester, Essex CO3 3QZ: March 2022 | Planning reference: 210264 |
|--|--|
| | CHER Event no.: ECC4706 |
| | Scheduled monument consent: S00241234 |
| | OASIS ref.: colchest3-421374 |
| | Grid Reference: TL 98748 25190 (centre) |
| | Number of site visits: 3 |
| | Dates of visit: 8th, 9th and 11th March 2022 |
| Nations of the coordinal Observations of announdry standards from a continuous manual that task | |

Nature of the work: Observation of groundworks for a swimming pool/hot tub Reason for condition: The development site is located approximately 750m west of Colchester town centre and lies within a designated heritage asset (Scheduled Monument number 1002173). % of total seen: 100% of the groundworks. Results:

An area 9.5m long by 4.3m wide was mechanically excavated through modern imported topsoil (L1, c 0.2m thick, mid-brown sandy humic soil) into modern made-ground (L2, c 1.0-2.0m thick, grey/ brown sandy-silt with brick, concrete, plastic and plywood observed). The pool was excavated from 1.2m deep to the south-west to 2.2m to the north-east.

As all groundworks occurred through modern made-ground nothing of archaeological significance was uncovered. This depth of modern made-ground has been observed during a number of archaeological evaluations and monitoring projects along Oaks Drive, thought to date to the construction of the housing estate in the 1970s.



Photograph 1 Beginning of excavation, looking north-west

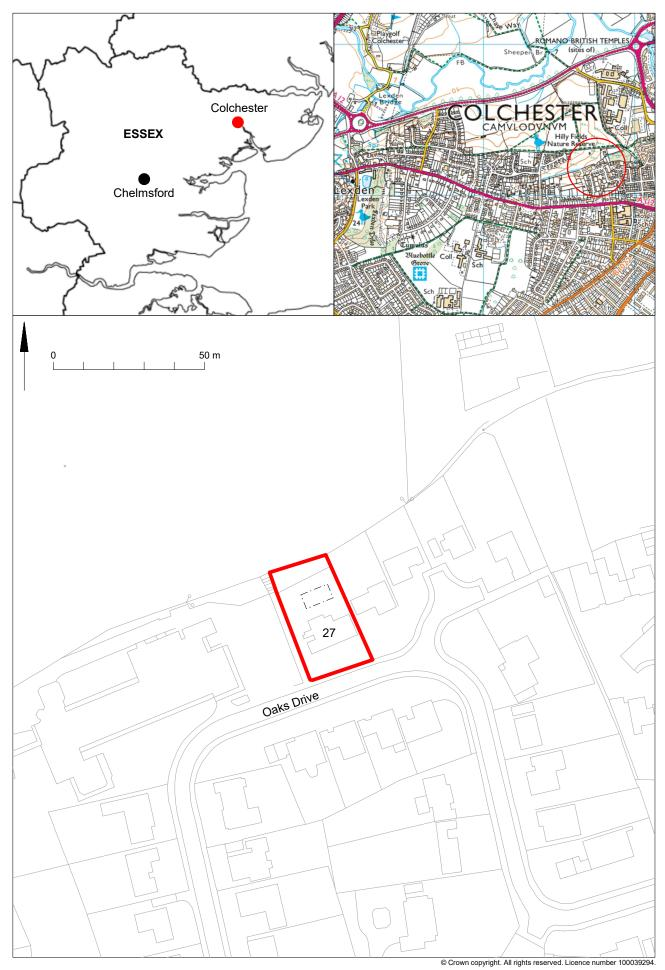


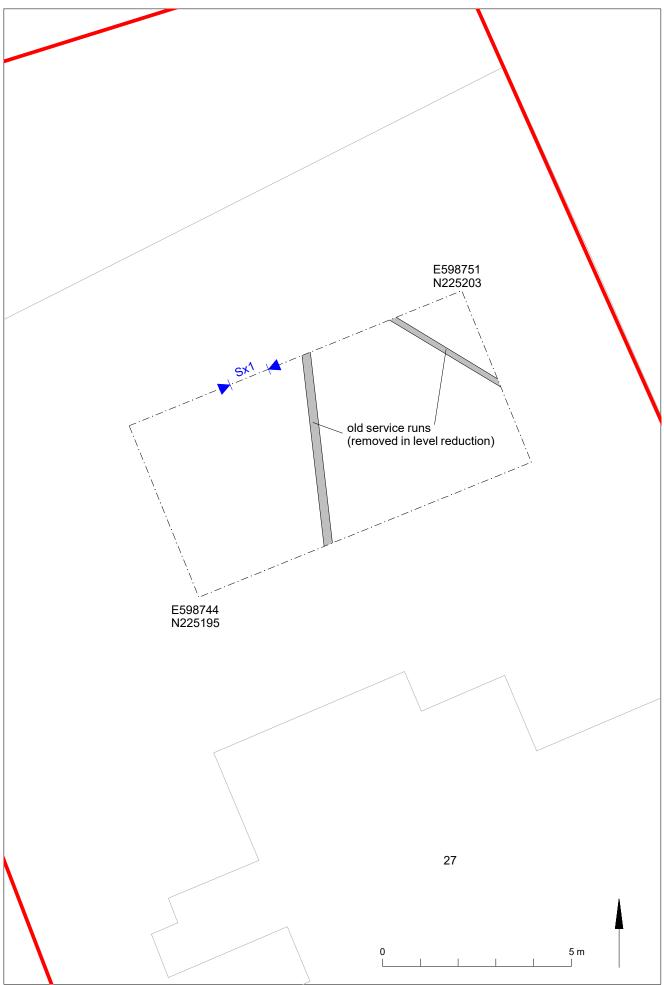
Photograph 2 Section, looking south-east



Photograph 3 Site shot, looking west

| Recorded by: Bronagh Quinn (<u>bq@catuk.org</u>) | Date: 20/04/2022 |
|--|------------------|
| Checked by: Philip Crummy (pc@catuk.org) | Date: 11/05/2022 |





© Crown copyright. All rights reserved. Licence number 100039294.

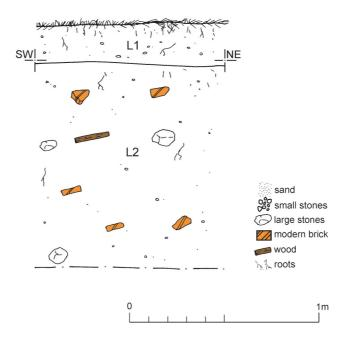


Fig 3 Representative section.

Summary for colchest3-421374

| OASIS ID (UID) | colchest3-421374 |
|--------------------------------------|---|
| Project Name | Archaeological monitoring at 27 Oaks Drive, Colchester, Essex, CO3 3QZ |
| Sitename | |
| Activity type | Watching Brief |
| Project Identifier(s) | 2021/05e |
| Planning Id | 210264 |
| Reason For Investigation | Planning requirement |
| Organisation Responsible for work | Colchester Archaeological Trust |
| Project Dates | 08-Mar-2022 - 11-Mar-2022 |
| Location | 27 Oaks Drive, Colchester, Essex, CO3 3QZ |
| | NGR : TL 98748 25190 |
| | LL: 51.8898198832852, 0.886782002165968 |
| | 12 Fig : 598748,225190 |
| Administrative Areas | Country : England |
| | County : Essex |
| | District : Colchester |
| | Parish : Colchester, unparished area |
| Project Methodology | Archaeological monitoring during groundworks for a new swimming pool, an area 9.5m long by 4.3m wide. |
| Project Results | Archaeological monitoring was carried out at 27 Oaks Drive, Colchester, Essex during groundworks for a new pool. The site is located within the Scheduled Monument (SM EX 46, HA 1002173) of Sheepen, a Late Iron Age/early Roman site. An area 9.5m long by 4.3m wide and 1.2- 2.2m deep was mechanically excavated through modern imported topsoil into modern made-ground. As all groundworks occurred through modern made-ground nothing of archaeological significance was uncovered. |
| Keywords | |
| Funder | |
| HER | Colchester Borough Council - unRev - STANDARD |
| Person Responsible for work | B, Quinn |
| HER Identifiers | |
| Archives | |