Archaeological evaluation on land at the former Norfolk Public House, 132 North Station Road, Colchester, Essex CO1 1UZ

April 2022



by Chris Lister

With contributions from Dr Matthew Loughton figures by Chris Lister and Emma Holloway

fieldwork by Chris Lister and Nicholas Pryke

commissioned by Andrew Feasey on behalf of the owner

NGR: TL 99259 26159 (centre) Planning ref.: 212350 CAT project ref.: 22/02b CHER code: ECC4703 OASIS ref.: colchest3-504986



Colchester Archaeological Trust Roman Circus House, Roman Circus Walk, Colchester, Essex, CO2 7GZ

tel.: 01206 501785 email: <u>cl@catuk.org</u>

CAT Report 1808 May 2022

Contents

| 1 | Summary | 1 |
|------|-----------------------------|----------|
| 2 | Introduction | 1 |
| 3 | Archaeological background | 1 |
| 4 | Aim | 2 |
| 5 | Results | 2 |
| 6 | Finds | 3 |
| 7 | Conclusion | 3 |
| 8 | Acknowledgements | 4 |
| 9 | References | 4 |
| 10 | Abbreviations and glossary | 4 |
| 11 | Contents of digital archive | 5 |
| 12 | Archive deposition | 5 |
| | | |
| Арр | pendix 1 Context list | 6 |
| Figu | Jres | after p6 |

CAT WSI OASIS summary sheet

List of photographs, tables and figures

Cover: The Norfolk Public House, looking south-west

| Photograph 1 | General trench shot, looking south-west | 3 |
|---------------|---|---|
| Fig 1 Site lo | cation | |

- Fig 1Site locationFig 2ResultsFig 3Representative section

1 Summary

An archaeological evaluation (one trial-trench) was undertaken on at the rear of the former Norfolk Public House, 132 North Station Road, Colchester, Essex in advance of the construction of a new office block with revised car parking and a sheltered bike store. No archaeological features were identified in the single 8m trench.

2 Introduction (Fig 1)

This is the report for an archaeological evaluation undertaken by the Colchester Archaeological Trust (CAT) on land to the rear of the former Norfolk Public House, North Station Road, Colchester, Essex which was carried out on 12th April 2022. The work was commissioned by Andrew Feasey of CPS Architecture Ltd on behalf of the owner, in advance of the construction of a new office block with revised car parking and a sheltered bike store.

As the site lies within an area highlighted by the EHER/CHER as having a high potential for archaeological deposits, an archaeological condition was recommended by the Colchester Borough Council Archaeological Advisor (CBCAA). This recommendation was for an archaeological evaluation by trial-trenching and was based on the guidance given in the *National Planning Policy Framework* (MHCLG 2019).

All archaeological work was carried out in accordance with a *Brief for an Archaeological Evaluation*, detailing the required archaeological work, written by Dr Simon Wood (CBCAA 2022), and a Written Scheme of Investigation (WSI) prepared by CAT in response to the Brief and agreed with the CBCAA (CAT 2022).

In addition to the Brief and WSI, all fieldwork and reporting was done in accordance with Historic England's *Management of Research Projects in the Historic Environment* (*MoRPHE*) (Historic England 2016), and with *Standards for field archaeology in the East of England* (EAA **14** and **24**). This report mirrors standards and practices contained in the Institute for Archaeologists' *Standard and guidance for archaeological evaluation* (CIfA 2014a) and *Standard and guidance for the collection, documentation, conservation and research of archaeological materials* (CIfA 2014b).

3 Archaeological background

The following archaeological background draws on the Colchester Archaeological Trust report archive and the Colchester Historic Environment Record (CHER numbers) accessed via the Colchester Heritage Explorer (<u>www.colchesterheritage.co.uk</u>).

The site is close to the location of a number of Roman burials including: a grave group found at 22 Mercers Way in 1939 during the construction of an air-raid shelter; three burials at the junction of Serpentine Road and Margaret Road recorded on the HER, including an urned cremation (MCC2516), a tile tomb (MCC2515) and a burial with 11 beads (MCC2517); a scatter of Roman urned cremations is recorded between Kings Meadow and the railway (MCC7690).

Between 1996-8 CAT carried out multi-phased fieldwork projects approximately 360m to the north-east of the current site at Turner Rise prior to the creation of the Asda supermarket and adjacent housing development. Sixty Roman cremation burials and pits with pyre debris were excavated in 1996-7. A range of burial types were recorded including both urned and un-urned examples, with several of the latter being large and regularly shaped. The cremation burials and pyre-related features were mainly of late 1st-2nd century date, and many lay in a circular cluster/ring towards the southern end of the cemetery area. The cemetery extended to the west of a possible Roman road (projects 96/4e & 98/2e CAT Report 1000 and CAT Report 322, MCC4940).

Work carried out by CAT in the vicinity of the site includes an archaeological evaluation by trial-trenching in the car park of the Globe Hotel on North Station Road in 2003 and a subsequent watching brief (CAT Reports 248 and 355, MCC5427). Two phases of Roman building were recorded. The later Roman phase featured a large building, the evidence for which was four robbed-out walls running on a NNW-SSE and a SSW-NNE alignment, which appear to match up with other Roman buildings excavated along North Station Road. The exceptionally great width (at least 2.2m) and depth (at least 1.2m) of one of the robber trenches suggests that it was an exterior wall to a Roman public building of at least two storeys. Both buildings appeared to have been of high status, having evidence of tiled roofs, heating systems and painted walls. The watching brief was required to locate more of these features, particularly the robbed-out walls and the course of the Roman road.

Nearby find spots include Roman coins found at 1 Mercers Way (MCC1208), 18 Cowdray Avenue (MCC1252) and at the old swimming baths (MCC1216). A quantity of Roman pot was recorded from around the junction of Serpentine Walk and Margaret Road, this is thought to be from a site Hull refers to as a possible pottery kiln site (MCC1341). Roman pottery has been found between Margaret Road and Catchpool Road (MCC1899) and at the Colchester Fire Station on Cowdray Avenue (MCC1332). Two English Civil War cannon balls were found in the garden at 14 Mercer Way (MCC2524).

4 Aim

The aims of the archaeological evaluation were to record the extent of any surviving archaeological deposits and to assess the archaeological potential of the site to allow the CBCAA to determine if further investigation is required.

5 Results (Figs 2-3)

One trial-trench was machine-excavated under the supervision of a CAT archaeologist. As per the Brief and WSI, trench T1 was 8m long by 1.8m wide. Due to site constraints which included the existing building, a new boundary fence and a timber smoking shelter, it was only possible to locate approximately two-thirds of the evaluation trench through the footprint of the proposed building.

The trench was cut through modern turf and topsoil (L1, 0.15m thick) overlying subsoil (L2, 0.3m thick) which sealed a layer of disturbed natural (L3 c 0.35m thick) which in turn sealed natural (L4, encountered at a depth of c 0.8m below current ground level, c 12.64m AOD). Modern pitting with inclusions of frogged brick, slate, pottery (predominantly flowerpot), wood and black plastic sacks cut each of these layers but no significant archaeological features were identified: a full context list with soil descriptions and measurements can be found in Appendix 1.

L3 produced three sherds of 19th-20th century pottery.



Photograph 1 General trench shot, looking south-west.

6 Finds

6.1 Pottery

by Dr Matthew Loughton

The evaluation produced three sherds of 19th-20th century pottery with a weight of 103g. These comprised Modern English stoneware (fabric F45M) and Staffordshire-type white earthenwares (fabric 48D). The only diagnostic sherd came from a Staffordshire-type white earthenware blue transfer printed bowl (EVE: 0.10). None of this material was retained.

7 Conclusion

Archaeological evaluation on land at the rear of the former Norfolk Public House, North Station Road identified only modern archaeological contexts.

None of the evidence recovered from the evaluation indicates any association with the sites recorded on the HER.

Although truncation caused by the modern contexts may have destroyed earlier, more significant archaeological contexts there is no obvious evidence to indicate the presence of such contexts in the immediate area of the evaluation trench.

8 Acknowledgements

CAT thanks Andrew Feasey and the owner for commissioning and funding the work. The project was managed by C Lister, fieldwork was carried out by C Lister with N Pryke. Figures are by C Lister and E Holloway. The project was monitored for Colchester Borough Council by Dr Simon Wood.

9 References

Note: all CAT reports, except for DBAs, are available online in PDF format at http://cat.essex.ac.uk

| CAT | 2022 | Health & Safety Policy |
|-------------------|-------|--|
| CAT | 2022 | Written Scheme of Investigation (WSI) for an archaeological |
| | | evaluation on land at the former Norfolk Public House, 132 North |
| | 0000 | Station Road, Colchester, Essex CO1 1UZ |
| CAT Report 248 | 2003 | An archaeological evaluation at the Globe Hotel, North Station Road, Colchester, Essex, October 2003. By Kate Orr |
| CAT Report | 2009 | Archaeological investigations at Turner Rise, Colchester, Essex, |
| 322 | 2000 | <i>1996-99</i> , by D Shimmin |
| CAT Report | 2006 | Report on a watching brief - 71 North Station Road (the Globe |
| 355 | | Hotel), Colchester, Essex, by K Orr |
| CAT Report | 2021 | A Miscellany of Colchester and Essex Sites: 1984-2000 By C |
| 1000 | | Crossan and H Brooks |
| CBCAA | 2022 | Brief for an Archaeological Evaluation at The Norfolk, North |
| | | Station Road, Colchester, by S Wood |
| ClfA | 2014a | Standard and guidance for archaeological evaluation |
| ClfA | 2014b | Standard and guidance for the creation, compilation, transfer and |
| | | deposition of archaeological archives |
| ClfA | 2014c | Standard and guidance for the collection, documentation, |
| | | conservation and research of archaeological materials |
| Gurney, D | 2003 | Standards for field archaeology in the East of England. East |
| | | Anglian Archaeology Occasional Papers 14 (EAA 14). |
| Historic | 2015b | Management of Research Projects in the Historic Environment |
| England | | (MoRPHE) |
| Medlycott, M | 2011 | Research and archaeology revisited: A revised framework for the |
| | | East of England. East Anglian Archaeology Occasional Papers 24 |
| | | (EAA 24) |
| MHCLG | 2019 | National Planning Policy Framework. Ministry of Housing, |
| | | Communities and Local Government. |

10 Abbreviations and glossary

| CAT | Colchester Archaeological Trust |
|-------------|---|
| CBC | Colchester Borough Council |
| CBCAA | Colchester Borough Council Archaeological Advisor |
| CHER | Colchester Historic Environment Record |
| ClfA | Chartered Institute for Archaeologists |
| context | specific location of finds on an archaeological site |
| EHER | Essex Historic Environment Record |
| feature (F) | an identifiable thing like a pit, a wall, a drain: can contain 'contexts' |
| layer (L) | distinct or distinguishable deposit (layer) of material |
| medieval | period from AD 1066 to c 1500 |
| modern | period from c AD 1800 to the present |
| natural | geological deposit undisturbed by human activity |
| NGR | National Grid Reference |
| OASIS | Online AccesS to the Index of Archaeological InvestigationS, |
| | http://oasis.ac.uk/pages/wiki/Main |
| section | (abbreviation sx or Sx) vertical slice through feature/s or layer/s |
| WSI | Written Scheme of Investigation |
| | |

11 Contents of digital archive

The report (CAT Report 1808) CBC evaluation Brief, CAT Written Scheme of Investigation Site digital photographs, thumbnails and log Graphic files Site data Survey data

12 Archive deposition

The digital archive is currently held by the Colchester Archaeological Trust at Roman Circus House, Roman Circus Walk, Colchester, Essex CO2 7GZ, but will be permanently deposited with the Archaeological Data Service.

© Colchester Archaeological Trust 2022

Distribution list:

Andrew Feasey The landowner Dr Simon Wood, Colchester Borough Council Planning Services Essex Historic Environment Record



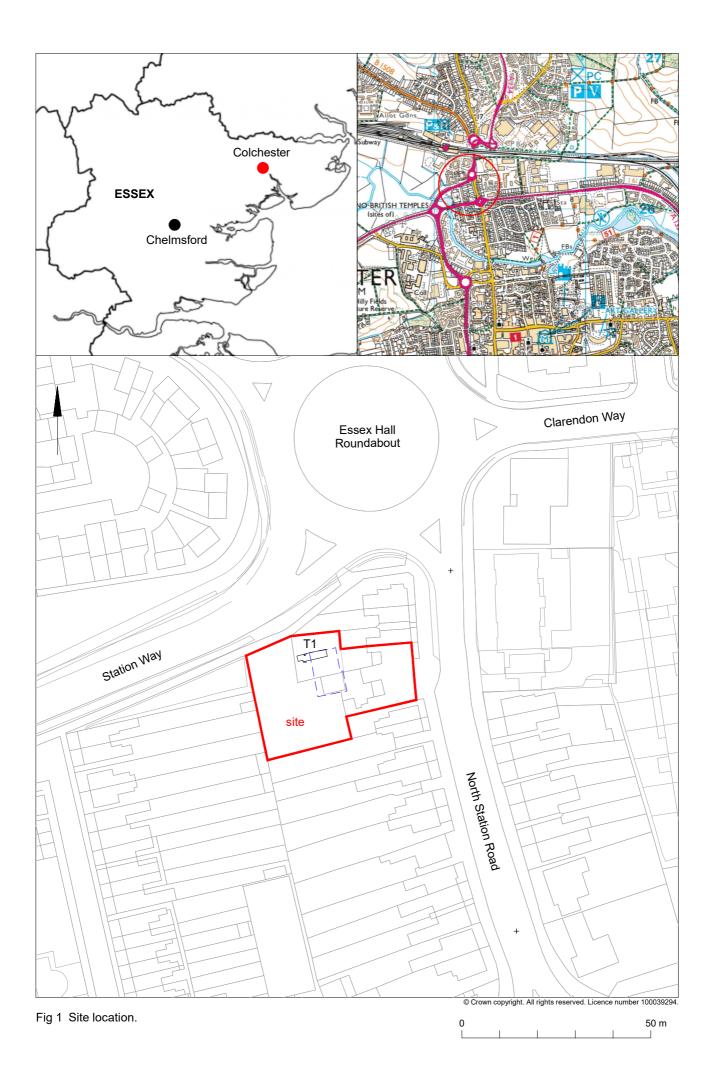
Colchester Archaeological Trust Roman Circus House, Roman Circus Walk, Colchester, Essex, CO2 7GZ

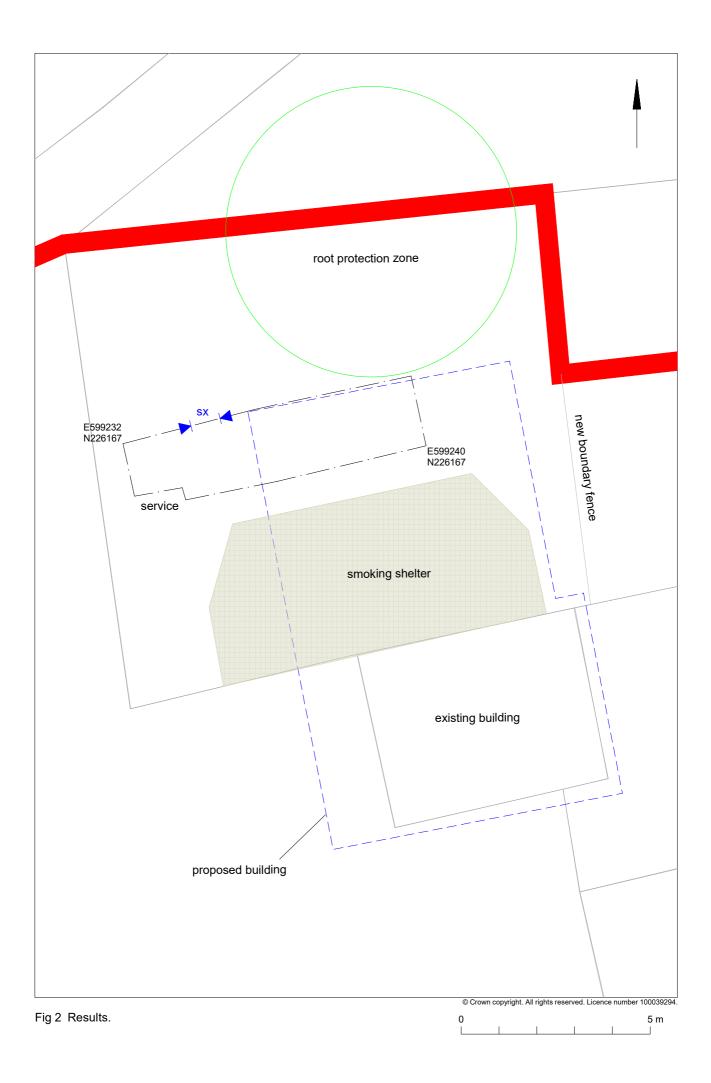
tel.: 01206 501785 email: cl@catuk.org

Checked by: Philip Crummy *Date:* 03/05/2022

Appendix 1 Context List

| Trench no. | Context | Finds no. | Context type | Description | Date |
|---------------|---------|--------------|-------------------|--|--------------|
| T1 | L1 | - | Turf/topsoil | Soft moist dark grey/black loamy and inclusions of tile/brick 2%, pot 2%, <i>c</i> 0.15m thick. | Modern |
| T1 | L2 | - | Subsoil | Soft moist dark grey/black silty loam with oyster flecks, brick flecks and inclusions of tile/brick 2%, <i>c</i> 0.3m thick. | Modern |
| T1 | L3 | 1 | Disturbed natural | Firm moist medium orange/brown silty clay with brick flecks and inclusions of gravel 50%, <i>c</i> 0.35m thick. | Modern |
| T1 | L4 | - | Natural | Firm moist medium orange/brown sand and inclusions of gravel 50%. | Post-glacial |





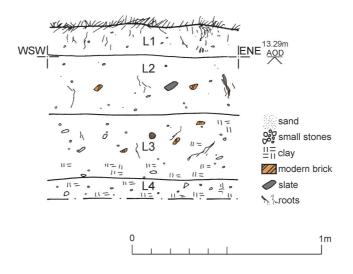


Fig 3 Representative section.

Written Scheme of Investigation (WSI) for an archaeological evaluation on land at the Former Norfolk Public House, 132 North Station Road, Colchester, Essex, CO1 1UZ

NGR: TL 99259 26159 (centre) District: Colchester Parish: Colchester

Planning references: 212350

Commissioned by: Andrew Feasey (CPS Architecture + Design) **On behalf of:** Landowner

Curating museum: Colchester CHER number: tbc

CAT project code: 2022/02b OASIS project number: colchest3-504986

Contract Manager: Chris Lister **Fieldwork Manager:** Adam Wightman

CBC monitor: Dr Simon Wood

This WSI written: 01/03/2022



COLCHESTER ARCHAEOLOGICAL TRUST, Roman Circus House, Roman Circus Walk, Colchester, Essex, CO2 7GZ

tel: 01206 501785 option 1 email: <u>services@catuk.org</u>

Site location and description

The proposed development site is located c 1.01km northwest of the centre and walled historic core of Colchester at The former Norfolk PH, 132 North Station Road Colchester, Essex (Fig 1). The site is centred on national grid reference (NGR) TL 99366 25664.

The development area is located within Colchester Conservation Area no. 4: North Station and Environs (DCC26090). The proposed new building is to be built within the now disused car park to the rear of the former public house. The ground surface is currently tarmac.

Proposed work

The development comprises the erection of a new office block with revised car park including a sheltered bike store and any associated groundworks.

Archaeological background

The following archaeological background draws on the Colchester Archaeological Trust report archive and the Colchester Historic Environment Record (CHER numbers) accessed via the Colchester Heritage Explorer (www.colchesterheritage.co.uk).

The site is close to the location of a number of Roman burials including; a grave group found at 22 Mercers Way in 1939 during the construction of an air-raid shelter; at the junction of Serpentine Road and Margaret Road there are three recorded burials on the HER, including an urned cremation (MCC2516), tile tomb (MCC2515) and a burial with 11 beads (MCC2517); A scatter of Roman urned cremations is recorded between Kings Meadow and the railway (MCC7690).

Between 1996-8CAT carried out multiphased fieldwork projects approximately 360m to the northeast of the current site at Turner Rise prior to the creation of the Asda supermarket and adjacent housing development. Sixty Roman cremation burials and pits with pyre debris were excavated in 1996-7. A range of burial types were recorded including both urned and unurned examples, with several of the latter being large and regularly shaped. The cremation burials and pyre-related features were mainly of late 1st-2nd century date, and many lay in a circular cluster/ring towards the southern end of the cemetery area. The cemetery extended to the west of a possible Roman road (projects 96/4e & 98/2e CAT Report 1000 and CAT Report 322, MCC4940).

Work carried out by CAT nearby include an archaeological evaluation by trial-trenching in the car-park of the Globe Hotel on North Station Road in 2003 (CAT Report 248 and 355, MCC5427). Two phases of Roman building were recorded. The later Roman phase featured a large building, the evidence for which was four robbed-out walls running on a NNW-SSE and a SSW-NNE alignment, which appear to match up with other Roman buildings excavated along North Station Road. The exceptionally great width (at least 2.2m) and depth (at least 1.2m) of one of the robber trenches suggests that it was an exterior wall to a Roman public building of at least two storeys. Both buildings appeared to have been of high status, having evidence of tiled roofs, heating systems and painted walls. The watching brief was required to locate more of these features, particularly the robbed-out walls and also the course of the Roman road.

Nearby find spots include a Roman coins found at 1 Mercers Way (MCC1208), 18 Cowdray Avenue (MCC1252) and at the old Swimming baths (MCC1216). A quantity of Roman pot was recorded from around the junction of Serpentine Walk and Margaret Road, this is thought to be from a site Hull refers to as a possible pottery kiln site (MCC1341). Roman pottery has been found between Margaret Road and Catchpool Road (MCC1899) and at the Colchester Fire Station on Cowdray Avenue (MCC1332) and two civil war cannon balls were found in the garden at 14 Mercer Way (MCC2524).

Project background

A planning application was made to Colchester Borough Council in August 2021 (application No. 212350) for the proposed *commercial office block (resubmission of application 211722).*

As the site lies within an area highlighted by the CHER as having a high potential for archaeological deposits, an archaeological condition was recommended by the Colchester Borough Council Archaeological Advisor (CBCAA). The recommended archaeological condition is based on the guidance given in the *National Planning Policy Framework* (MHCLG 2019).

Requirement for work (Fig 1)

The required archaeological work as stated in the Project Brief written by CBCAA (CBC 2022) was for an archaeological evaluation.

One linear trench, 8m long by 1.8m wide, will be positioned within the footprint of the proposed new building.

The work is required to enable the archaeological resource, both in quality and extent, to be accurately quantified. It is also required to:

- Identify the date, approximate form and purpose of any archaeological deposit, together with its likely extent, localised depth and quality of preservation.
- Evaluate the likely impact of past land uses, and the possible presence of masking colluvial/alluvial deposits.
- Establish the potential for the survival, condition and significance of environmental evidence.
- Establish the potential for the survival and condition of environmental evidence.
- Establish an archaeological deposit model for below-ground archaeological remains across the site.
- Provide sufficient information to construct an archaeological conservation strategy, dealing with preservation, the recording of archaeological deposits, working practices, timetables and orders of cost.

Contingencies will be included for scientific analysis of significant deposits such as absolute dating, soil micromorphological and geochemical analysis of floor and dark earth deposits.

Further archaeological investigation could be required if unusual deposits or other archaeological finds of significance are recovered, this decision will be made by the CBCAA and will be the subject of an additional brief and WSI.

General methodology

All work carried out by CAT will be in accordance with:

- professional standards of the Chartered Institute for Archaeologists, including its *Code of Conduct* (ClfA 2014a, b & c)
- Standards and Frameworks published by East Anglian Archaeology (Gurney 2003, Medlycott 2011) and the recent review updates on https://researchframeworks.org/eoe/
- relevant Health & Safety guidelines and requirements (CAT 2021)
- the Project Brief issued by the CBCAA (CBC 2022).

Professional CAT field archaeologists will undertake all specified archaeological work, for which they will be suitably experienced and qualified.

Notification of the supervisor/project manager's name and the start date for the project will be provided to CBCAA one week before start of work.

Unless it is the responsibility of other site contractors, CAT will study mains service locations and avoid damage to these.

At the start of the project (when the WSI is written) an OASIS online record <u>http://ads.ahds.ac.uk/project/oasis/</u> will be initiated and key fields completed (Activity type, Location and Reviewers/Admin areas). At the end of the project all parts of the OASIS online form will be completed for submission to CHER. This will include an uploaded .PDF version of the entire report.

A unique HER event number will be obtained from the CBCAA prior to the commencement of fieldwork. The curating museum will be notified of the details of the project and the event code, which will be used to identify the project archive when depositing at the end of the project.

Staffing

The number of field staff for this project is estimated as follows: One supervisor plus two archaeologists for one day.

In charge of day-to-day site work: Ben Holloway/Harvey Furness/Nigel Rayner.

Evaluation methodology

Where appropriate, modern overburden and any topsoil stripping/levelling will be performed using a mechanical excavator equipped with a toothless ditching bucket under the supervision and to the satisfaction of a professional archaeologist. If no archaeologically significant deposits are exposed, machine excavation will continue until natural subsoil is reached.

Where necessary, areas will be cleaned by hand to ensure the visibility of archaeological deposits.

If archaeological features or deposits are uncovered time will be allowed for these to be excavated, planned and recorded.

All features or deposits will be excavated by hand. This includes a 50% sample of discrete features (pits, etc), at least a 10% of linear features (ditches, etc) in 1m wide sections, and 100% of complex structures/features. Complex archaeological structures such as walls, kilns or ovens will be carefully cleaned, planned and fully recorded, but where possible left *in situ*. Only if it can be demonstrated that the complex structure/feature is likely to be destroyed by groundworks will it be removed, or on the rare occasion where full excavation is necessary to achieve the objectives of the evaluation.

Burials, if encountered, will be left *in situ* at this evaluation stage with an on site human bone specialist available to record as much information as possible (see human remains section below).

Fast hand-excavation techniques involving (for instance) picks, forks and mattocks will not be used on complex stratigraphy.

A sondage will be excavated in each trench to test the stratigraphy of the site. This will occur in every trench unless it can be demonstrated that a feature excavated within a particular trench has clearly penetrated into natural.

A representative section will be drawn of each trench, to include ground level, the depth of machining within the trench and the depth of any sondages.

A metal detector will be used to examine the trench, contexts and spoil heaps, and the finds recovered.

Individual records of excavated contexts, layers, features or deposits will be entered on proforma record sheets. Registers will be compiled of finds, small finds and soil samples.

Site surveying

The excavation area and any features will be surveyed by Total Station or GPS, unless the particulars of the features indicate that manual planning techniques should be employed. Normal scale for archaeological site plans and sections is 1:20 and 1:10 respectively, unless circumstances indicate that other scales would be more appropriate.

The site grid will be tied into the National Grid. Corners of the evaluation trenches will be located by NGR coordinates.

Environmental sampling policy

The number and range of samples collected will be adequate to determine the potential of the site, with particular focus on palaeoenvironmental remains including both biological remains (e.g. plants, small vertebrates) and small sized artefacts (e.g. smithing debris), and to provide information for sampling strategies on any future excavation. Samples will be collected for potential micromorphical and other pedological sedimentological analysis. Environmental bulk samples will be 40 litres in size (assuming context is large enough).

Sampling strategies will address questions of:

- the range of preservation types (charred, mineral-replaced, waterlogged), and their quality
- concentrations of macro-remains
- and differences in remains from undated and dated features
- variation between different feature types and areas of site

CAT has an arrangement with Val Fryer / Lisa Gray whereby any potentially rich environmental layers or features will be appropriately sampled as a matter of course. Trained CAT staff will process the samples and the flots will be sent to Val Fryer or Lisa Gray for analysis and reporting.

Should any complex, or otherwise outstanding deposits be encountered, VF or LG will be asked onto site to advise. Waterlogged 'organic' features will always be sampled. In all cases, the advice of VF/LG and/or the Historic England Regional Advisor in Archaeological Science (East of England) on sampling strategies for complex or waterlogged deposits will be followed, including the taking of monolith samples.

A contingency will be made in the budget for scientific assessment/analysis if suitable deposits are identified. This can include soil micromorphological and geochemical analysis of floors and dark earth deposits and/or absolute dating (such as archaeomagnetic and radiocarbon). The Historic England Regional Science Advisor will be consulted for advice.

Human remains

CBCAA will be notified immediately if any human remains are encountered during the evaluation.

Burials, if encountered, will be left *in situ* at this evaluation stage. Following Historic England guidance (2018), if the human remains are not to be lifted the project osteologist will be available to record the human remains in the ground.

If circumstances indicated it were prudent or necessary to remove remains from the site, the following criteria would be applied; if it is clear from their position, context, depth, or other factors that the remains are ancient, then normal procedure is to apply to the Department of Justice for a licence to remove them. Conditions laid down by the DoJ license will be followed.

If it seems that the remains are not ancient, then the coroner, the client, and the CBCAA will be informed, and any advice and/or instruction from the coroner will be followed.

Human remains removed from site for analysis may be sent for radiocarbon dating.

Photographic record

Will include both general and feature-specific photographs, the latter with scale and north arrow. A photo register giving context number, details, and direction of shot will be prepared on site, and included in site archive. Digital site photographs will be taken and archived as per Historic England guidelines (Historic England 2015a).

Finds

All significant finds will be retained.

All finds, where appropriate, will be washed and marked with site code and context number. CAT may use local volunteers to assist the CAT Finds Officer with this task.

Most of our finds reports are written internally by CAT Staff under the supervision and direction of Philip Crummy (Director) and Laura Pooley (Post-excavation Manager). This includes specialist subjects such as:

<u>ceramic finds (pottery and ceramic building material)</u>: Matthew Loughton <u>animal bones</u>: Alec Wade (or Adam Wightman, small groups only) <u>small finds, metalwork, coins, etc</u>: Laura Pooley <u>non-ceramic bulk finds:</u> Laura Pooley <u>flints</u>: Adam Wightman <u>environmental processing</u>: Bronagh Quinn <u>project osteologist (human remains)</u>: Meghan Seehra

or to outside specialists:

animal and human bone: Julie Curl (*Sylvanus*) <u>environmental assessment and analysis</u>: Val Fryer / Lisa Gray archaeometallurgy: David Dungworth <u>radiocarbon dating</u>: SUERC Radiocarbon Dating Laboratory, Glasgow <u>conservation/x-ray</u>: Laura Ratcliffe (LR Conservation) / Norfolk Museums Service, Conservation and Design Services

Other specialists whose opinion can be sought on large or complex groups include: <u>flint:</u> Tom Lawrence <u>prehistoric pottery: S</u>tephen Benfield / Nigel Brown / Paul Sealey <u>Roman pottery:</u> Stephen Benfield / Paul Sealey / Jo Mills / Gwladys Monteil <u>Roman brick/tile</u>: Ian Betts (MOLA) <u>Roman glass</u>: Hilary Cool <u>small finds:</u> Nina Crummy <u>other</u>: EH Regional Adviser in Archaeological Science (East of England).

All finds of potential treasure will be removed to a safe place, and the coroner informed immediately, in accordance with the rules of the Treasure Act 1996. The definition of treasure is given in pages 3-5 of the Code of Practice of the above act. This refers primarily to gold or silver objects.

Requirements for conservation and storage of finds will be agreed with the appropriate museum prior to the start of work, and confirmed to CBCAA.

A contingency will be made in the budget for scientific assessment/analysis if suitable deposits are identified. This can include soil micromorphological and geochemical analysis of floors and dark earth deposits and/or absolute dating (such as archaeomagnetic and radiocarbon). The Historic England Regional Science Advisor will be consulted for advice.

Results

Notification will be given to CBCAA when the fieldwork has been completed

An appropriate archive will be prepared to minimum acceptable standards outlined in *Management of Research Projects in the Historic Environment* (Historic England 2015b).

The report will be submitted within three months of the end of fieldwork, with a copy supplied to CBCAA as a PDF.

The report will contain:

- Location plan of groundworks. At least two corners of which will be given 10 figure grid references.
- Section/s drawings showing depth of deposits from present ground level with Ordnance Datum,
 - vertical and horizontal scale.
- Archaeological methodology and detailed results including a suitable conclusion and discussion and results referring to Regional Research Frameworks (Medlycott 2011).
- All specialist reports or assessments
- A concise non-technical summary of the project results.

An EHER summary sheet will also be completed within four weeks and supplied to CBCAA.

Results will be published, to at least a summary level (i.e. round-up in *Essex Archaeology & History*) in the year following the archaeological field work. An allowance will be made in the project costs for the report to be published in an adequately peer reviewed journal or monograph series.

A PDF copy of the full report will be uploaded by CAT to the OASIS website and the Colchester Archaeological Trust's Online Report Library (<u>http://cat.essex.ac.uk/</u>), both of which are publicly accessible

Archive deposition

It is a policy of Colchester Borough Council that the integrity of the site archive be maintained (i.e. all finds and records should be properly curated by a single organisation), with the archive available for public consultation. To achieve this desired aim it is assumed if there are any artefacts that the full archive will be deposited in Colchester Museums *unless otherwise agreed in advance*. (A full *copy* of the archive shall in any case be deposited).

By accepting this WSI, the client agrees to deposit the archive, including all artefacts, at Colchester & Ipswich Museum.

The requirements for archive storage will be agreed with the curating museum. If the finds are to remain with the landowner, a full copy of the archive will be housed with the curating museum.

The archive will be deposited with Colchester & Ipswich Museum or an alternate repository (approved by COLEM and CBCAA) within 3 months of the completion of the final publication report, with a summary of the contents of the archive supplied to CBCAA.

If there area no archaeological finds retained from the evaluation the full digital archive will be curated with the Archaeology Data Service, or similar accredited digital archive repository, that safeguard the long-term curation of digital records. Prior to deposition CAT's data management plan (based on the official guidelines from the Digital Curation Centre [DCC 2013]) will ensure the integrity of the digital archive.

The CBCAA will be notified of the archiving timetable throughout the project and once deposition has occurred.

A digital / vector drawing of the site be given to the CBCAA for integration into the HER.

Monitoring

CBCAA will be responsible for monitoring progress and standards throughout the project, and will be kept regularly informed during fieldwork, post-excavation and publication stages.

Notification of the start of work will be given to CBCAA one week in advance of its commencement.

Any variations in this WSI will be agreed with CBCAA prior to them being carried out.

CBCAA will be notified when the fieldwork is complete.

The involvement of CBCAA shall be acknowledged in any report or publication generated by this project.

References

Note: CAT reports, except for DBAs, are available online in PDF format at http://cat.essex.ac.uk

| Brown, D | 2011 | Archaeological Archives: A guide to best practice in creation, compilation, transfer and curation. 2nd Edition |
|----------------------------------|-------------|--|
| CAT | 2021 | Health & Safety Policy |
| CAT Report 248 | 2003 | An archaeological evaluation at the Globe Hotel, North Station Road, Colchester, Essex, October 2003. By Kate Orr |
| CAT Report 322 | forthcoming | A Roman cremation cemetery at Turner Rise, Colchester, Essex, CO4 5TU February 1996 - February 1998. By D Shimmin |
| CAT Report 355 | 2006 | An archaeological watching brief at 71 North Station Road (the former Globe Hotel), Colchester, Essex. By K Orr |
| CAT Report 1000 | forthcoming | A miscellany of unpublished Colchester and Essex sites: 1984-2000 (sites not published in any Colchester Archaeological Report, or in the CAT Report Series from 1997). By H Brooks |
| CBCAA | 2022 | Brief for an Archaeological Evaluation at The Norfolk, North Station Road, Colchester, by Simon Wood |
| ClfA | 2014a | Standard and guidance for archaeological evaluation |
| CIfA | 2014b | Standard and guidance for the creation, compilation, transfer and deposition of archaeological archives |
| ClfA | 2014c | Standard and guidance for the collection, documentation, conservation and research of archaeological materials |
| Digital Curation Centre (DCC) | 2013 | Checklist for Data Management Plan v. 4.0 |
| Gurney, D | 2003 | <i>Standards for field archaeology in the East of England.</i> East Anglian Archaeology Occasional Papers 14 (EAA 14). |
| Historic England | 2015a | Digital Image capture and File Storage: Guidelines for best practice. By S Cole & P Backhouse |
| Historic England | 2015b | Management of Research Projects in the Historic Environment (MoRPHE) |
| Historic England | 2018 | The Role of the Human Osteologist in an Archaeological Fieldwork Project. By S Mays, M Brickley and J Sidell |
| Medlycott, M | 2011 | Research and archaeology revisited: A revised framework for the East of England. East Anglian Archaeology Occasional Papers 24 (EAA 24) |

MHCLG

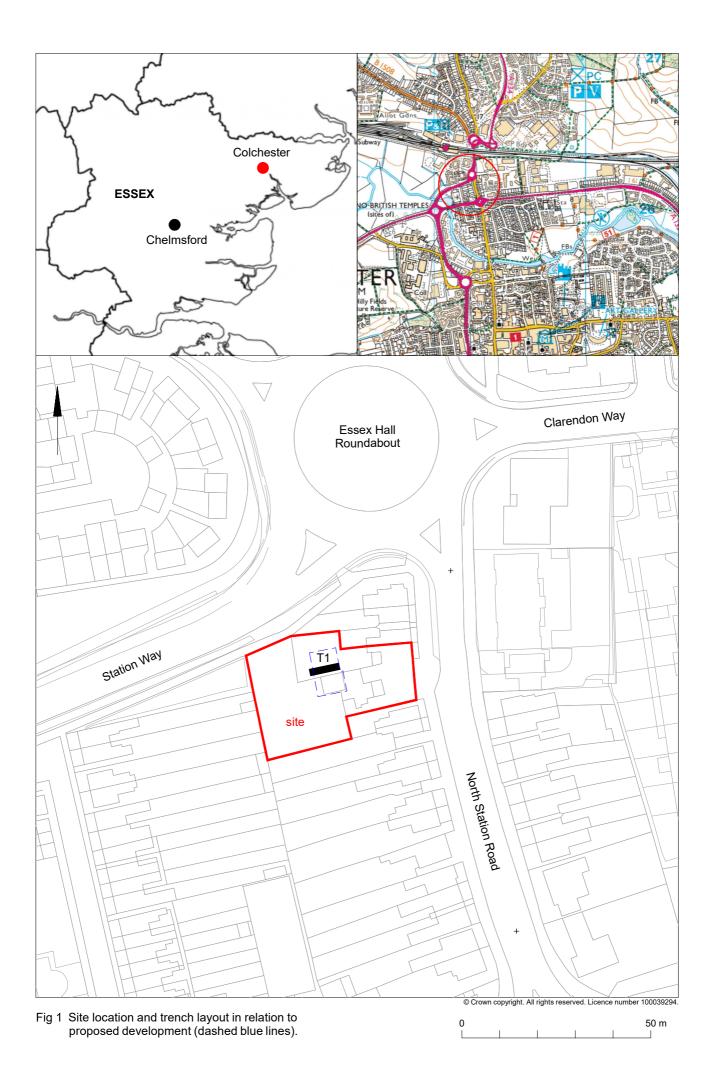
2019 *National Planning Policy Framework.* Ministry of Housing, Communities and Local Government.

E Holloway



Colchester Archaeological Trust, Roman Circus House, Roman Circus Walk, Colchester, Essex, CO2 2GZ

tel: 01206 501785 option 4 email: <u>eh@catuk.org</u>



Summary for colchest3-504986

| OASIS ID (UID) | colchest3-504986 |
|--------------------------------------|--|
| Project Name | Archaeological evaluation on land at the former Norfolk Public House, 132 North Station Road, Colchester, Essex CO1 1UZ - April 2022 |
| Sitename | |
| Activity type | Evaluation |
| Project Identifier(s) | 2022/02b |
| Planning Id | 212350 |
| Reason For Investigation | Planning: Post determination |
| Organisation Responsible for work | Colchester Archaeological Trust |
| Project Dates | 12-Jun-2022 - 12-Jun-2022 |
| Location | land at the Former Norfolk Public House, 132 North Station Road, |
| | Colchester, Essex, CO1 1UZ |
| | NGR : TL 99259 26159 |
| | LL : 51.8983386262345, 0.894757050778345 |
| | 12 Fig : 599259,226159 |
| Administrative Areas | Country : England |
| | County : Essex |
| | District : Colchester |
| | Parish : Colchester, unparished area |
| Project Methodology | An evaluation advance of the construction of a new office block with revised car parking and a sheltered bike store. All archaeological work was carried out in accordance with a Brief for an Archaeological Evaluation, detailing the required archaeological work, written by Dr Simon Wood (CBCAA 2022), and a Written Scheme of Investigation (WSI) prepared by CAT in response to the Brief and agreed with the CBCAA (CAT 2022). One trial-trench was machine-excavated under the supervision of a CAT archaeologist. |
| | As per the Brief and WSI, trench T1 was 8m long by 1.8m wide. Due to site constraints which included the existing building, a new boundary fence and a timber smoking shelter, it was only possible to locate approximately two-thirds of the evaluation trench through the footprint of the proposed building. |
| | In addition to the Brief and WSI, all fieldwork and reporting was done in accordance with Historic England's Management of Research Projects in the Historic Environment (MoRPHE) (Historic England 2016), and with Standards for field archaeology in the East of England (EAA 14 and 24). This report mirrors standards and practices contained in the Institute for Archaeologists' Standard and guidance for archaeological evaluation (CIfA 2014a) and Standard and guidance for the collection, documentation, conservation and research of archaeological materials (CIfA 2014b). |

| Project Results | Archaeological evaluation on land at the rear of the former Norfolk Public House, North Station Road identified only modern archaeological contexts. The trench was cut through modern turf and topsoil (L1, 0.15m thick) overlying subsoil (L2, 0.3m thick) which sealed a layer of disturbed natural (L3 c 0.35m thick) which in turn sealed natural (L4, encountered at a depth of c 0.8m below current ground level, c 12.64m AOD). Modern pitting with inclusions of frogged brick, slate, pottery (predominantly flowerpot), wood and black plastic sacks cut each of these layers but no significant archaeological features were identified None of the evidence recovered from the evaluation indicates any association with the sites recorded on the HER. Although truncation caused by the modern contexts may have destroyed earlier, more significant archaeological contexts there is no obvious evidence to indicate the presence of such contexts in the immediate area of the evaluation trench. |
|-----------------------------|--|
| Keywords | |
| Funder | |
| HER | Colchester Borough Council - unRev - STANDARD |
| Person Responsible for work | C, Lister |
| HER Identifiers | HER Event No - ECC4703 |
| Archives | Digital Archive - to be deposited with Archaeology Data Service Archive; |